GEORGIA STATE DIVISION OF CONSERVATION

DEPARTMENT OF MINES, MINING AND GEOLOGY
GARLAND PEYTON, Director

THE GEOLOGICAL SURVEY Bulletin Number 66


ZONATION OF THE MIDDLE AND UPPER ORDOVICIAN STRATA IN NORTHWESTERN GEORGIA

 $\mathbf{B}\mathbf{y}$

Arthur T. Allen and James G. Lester
Emory University



ATLANTA 1957



To His Excellency, Marvin Griffin, Governor Commissioner Ex-Officio State Division of Conservation

Sir:

I have the honor to submit herewith Georgia Geological Survey Bulletin No. 66, "Zonation of the Middle and Upper Ordovician Strata in Northwestern Georgia" by Dr. Arthur T. Allen and Dr. James G. Lester of Emory University.

This report contains much data and general information upon the Ordovician formations of northwest Georgia, including correlation of these beds and detailed measured sections and zonal descriptions.

This work will be in continuous demand in the future by geologists who are engaged in geologic mapping, paleontological research, and the investigation of the mineral resources of this part of Georgia.

The manner of preparing and publishing this report is an example of the value of cooperation between a private institution of learning and a state agency. The cost of the necessary research and the preparation of the manuscript was borne by personnel of the Department of Geology of Emory University. The State's share of the expense was limited to the cost of publishing.

Very respectfully yours,

Garland Peyton

Director

TABLE OF CONTENTS

	rage
Abstract	1
Introduction	2
Location of Area	
General Geology of the Area	4
Previous work	4
Acknowledgments	
Method of Zonation	
Description of Measured Sections	6
Near-Shore Facies	8
Introduction	
Mill Creek Strike Belt Sections	8
1. New Hope Church	
2. Hamilton Mountain	8
3. Rocky Face	
4. Mill Creek	
5. Dug Gap	
Master's Pasture	
6. Furnace Creek	
7. Horn Mountain	
8. Johns Mountain	
General Description of Near-Shore Zones	. 16
Zone +5	16
Zone +4	
Zone +3	
Zone +2	
Zone +1	
Zone 0	
Zone —1	
Zone —2	
Zone —3	
Zone —4	
Zone —5	
Offshore Facies	94
Introduction	
Rabbit Valley Strike Belt Sections	96
1. Friendship Church	
2. Pleasant Valley	
3. Benchmark 120	Z
4. Chickamauga Creek	
5. Maddox Gap	
6. Smith Gap	31
Chickamauga Valley Strike Belt Sections	6.
1. Bethel Church	
2. Telephone Line	34

	Page
3. Pigeon Mountain	35
4. T. A. G. Railroad	36
	37
	38
Chattanooga Valley Strike Belt S	
	40
2. Cooper Heights Quarry	41
	41
Lookout Valley Strike Belt Secti	
1. Morganville	44
	44
3. Union	44
4. U.S. Highway 11	45
General Description of Offshore Zo	nes 47
	47
+7	48
+6	50
+5	52
+4	53
+3	55
+2	58
+1	60
0	63
—1	67
2	
3	
-4	
<u>—6</u>	
 7	
8	
— 9	
—10	
—11	93
—12	
—13	
Conclusions	101

TABLE OF PLATES

PLAT	Page Page
1.	Index Map of Area Showing Location of Sections
2.	Mill Creek Strike Belt Sections15
3.	Rabbit Valley Strike Belt Sections 33
4.	Chickamauga Valley Strike Belt Sections 39
5.	Chattanooga Valley Strike Belt Sections 43
6.	Lookout Valley Strike Belt Sections46
7.	Correlation of Generalized Strike Belt Sections105
8.	Stratigraphic Relations of Ordovician Strata106
9.	Zonal Distribution of Fossils (in pocket)in pocket

TABLE OF PHOTOGRAPHS

Figu	RE P.	age
1.	Bentonite overlying massive quartzite in roadcut of U. S. Highway 41 at Hassler's Mill	20
2.	Jointing in siltstone of —1 Zone in roadcut of U. S. Highway 41 west of Hassler's Mill ——————————————————————————————————	21
3.	Sandstone layer in —2 Zone on west side of Rocky Face Mountan at Dug Gap	22
4.	Red argillaceous calcilutite in Master's Pasture, west of Dug Gap Road	25
5.	Invertebrate tracks in green chert layer in Rabbit Valley	64
6.	Bentonite horizon in McFarland Gap Quarry, Chickamauga Valley	65
7.	Hesperorthis and Sowerbyella coquina in Chickamauga Valley	72
8.	Folding in limestone in Work Farm Quarry	75
9.	Thinly bedded limestone in Rabbit Valley	78
10.	Red and yellow calcareous siltstones along Georgia Highway 151 in Rabbit Valley	85
11.	Black chert "ropes" west of Georgia Highway 151 at Friendship Church	90
12.	Mud cracks in Rabbit Valley	94

			1
			1
			1
1			
			1
			1
			1
			1
			1
			1
			1
			1
			1
		٠	
	v		
a.			
		•	
		•	

ZONATION OF THE MIDDLE AND UPPER ORDOVICIAN STRATA IN NORTHWEST GEORGIA

Arthur T. Allen and James G. Lester

ABSTRACT

Five belts of Ordovician strata have been mapped and measured. The Mill Creek Belt is the Near-Shore Facies and Rabbit Valley, Chickamauga Valley, Chattanooga Valley, and Lookout Valley Strike Belts comprise the Offshore Facies.

A layer of bentonite occurring just above the contact between the middle and upper Ordovician strata is easily recognizable in all strike belts. The horizon has been designated as the O Zone and all beds above and below have been divided into distinct lithologic and paleontologic units and assigned plus or minus zone numbers. Five plus zones and five minus zones are separated in the Near-Shore Facies and eight plus zones and thirteen minus zones are separated in the Offshore Facies.

Detailed measured sections and generalized zonal descriptions are presented as evidence for the stratigraphic and depositional conclusions. The zonal distribution of fossils is included in chart form in pocket.

INTRODUCTION

The present investigation is an outgrowth of dissatisfaction with our inability to correlate beds of known Ordovician strata with previously defined formations. Shortly after establishing the Emory Geology Camp near Ringgold in 1948, this difficulty became apparent. As a result a detailed study of Ordovician strata was begun in the summer of 1950 and has been continued during the field seasons up to the present time.

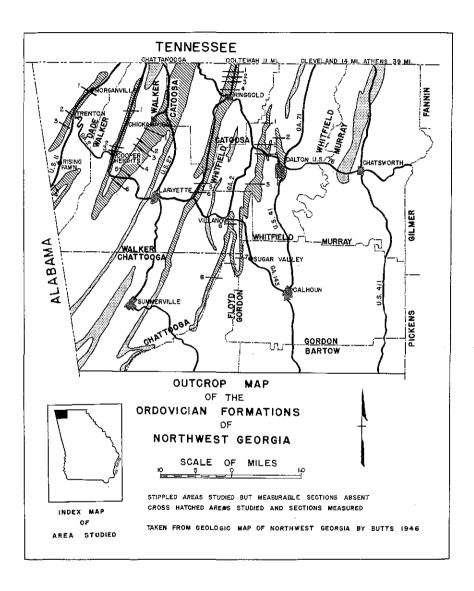
The authors have carefully collected data from all the available exposures and have measured more than 50 detailed stratigraphic sequences. Many students have worked on and contributed greatly to this study. Special credit should be given to C. Wright, L. Vest, R. Murphy, T. Ingram, J. B. Moore, and L. Buzarde who have worked on individual areas and have presented theses related to this general topic.

Location of Area

The Ordovician strata (Plate 1) studied occur in Whitfield, Chattooga, Catoosa, Walker, Gordon, and Dade Counties. The outcrop pattern occupies approximately 145 square miles of the 1025 square miles of the area of these counties.

Outcrops are scattered in all of the strike belts but are poorer and represent only a restricted part of the sequence in the easternmost belt in Murray County, in the small belt to the west of Georgia Highway 71, and in the southern portion of the strike belts. For this reason the northern portion of the five westernmost belts were selected for detailed investigation. More specifically the area is bounded by longitude 85°00' on the east, 85°37'30" on the west; latitude 35°00' on the north, and 34°37'30" on the south.

Fortunately, the area has almost complete map coverage by the Tennessee Valley Authority Seven and One-Half Minute Quadrangle Series. The following quadrangle maps were used: Ringgold, Ga.-Tenn.; Tunnel Hill, Ga.; Villanow, Ga.; East Ridge, Ga.-Tenn.; Nickajack Gap, Ga.; Catlett, Ga.; Fort Oglethorpe, Ga.-Tenn.; Kensington, Ga.; Hooker, Ga.-Tenn.; Durham, Ga.; Cedar Grove, Ga.; Shell Mound, Ga.-Ala.-Tenn.; Trenton, Ga.-Ala.; and Sulphur Springs, Ala.-Ga. Catoosa and Dalton Quadrangles of the United States Geologi-



cal Survey Fifteen Minute Series were used for those areas not covered by the Tennessee Valley Authority Maps.

General Geology of the Area

Within the area all rocks are of Paleozoic age and formations representing all periods from Cambrian to Pennsylvanian, with Devonian strata restricted, are exposed. Twenty-six formations with an aggregate thickness of 11,500 feet more or less are present.

Physiographically the area is classed as Valley and Ridge except for the presence of a small part of the Cumberland Plateau in the extreme northwest corner. The larger and highest mountains, Lookout and Little Sand, are capped with lower Pennsylvanian strata; the secondary ridges are monoclinal and capped by the Silurian Red Mountain Formation. Third order ridges are composed of Knox residuum. The Knox Formation forms the lower limit and the Red Mountain Formation, the upper limit of the strata included in this study, all of which crop out in the valleys and on the scarp slopes of the monoclinal ridges. Structurally it is a region of northeast trending synclinal mountains and anticlinal valleys.

High angle overthrust faults, both simple and bifurcating are common and trend in directions essentially paralleling the ridges and valleys. No attempt is made to present the structural detail of the area and the study has been restricted to the sedimentary and the stratigraphic relations.

Previous Work

The pioneer worker on the Paleozoic rocks of Georgia was C. W. Hayes of the United States Geological Survey. The Ordovician rocks were first described in the Rome Folio by Hayes (1902) in which he named the thick sequence of limestones between the Knox Formation and the Red Mountain Formation the Chickamauga limestones. At that time, however, the Ordovician period was not recognized and the Chickamauga was included as part of the Silurian system.

Since 1894 nineteen papers have been published on the Paleozoic area in Georgia, twelve of these appearing since 1900. Five of these have dealt almost exclusively with eco-

nomic aspects and only three have dealt specifically with any Ordovician strata.

Butts (1948) dealt with the regional aspects of the Paleozoic rocks of northwest Georgia. Munyan (1951) briefly discussed the eastern facies of Ordovician strata occurring in the Dalton Quadrangle and Allen and Lester (1954) figured some Ordovician fossils.

Butts (1926, 1940, 1948) in his work in Alabama, Virginia, and Georgia attempted to bring the nomenclature of Ordovician strata into harmony with that of Ulrich (1911) and others. Ulrich and Schuchert (1902) suggested that east-west variation in the stratigraphic sequence resulted from parallel barriers separating the Appalachian Geosyncline into separate troughs. Ulrich (1911) recognized the presence and absence of lithologic units in parallel strike belts but continued to attribute this to different troughs of deposition. Raymond (1920) suggested that this condition might result from differences in depth of water and distance from shore.

Undoubtedly much of the difficulty in correlation of the Ordovician strata has resulted from Butts' acceptance of Ulrich's hypotheses rather than that of Raymond. Cooper and Prouty (1940) challenged earlier work in Tennessee and Virginia and proposed a new system of classification.

Many significant papers on Ordovician problems in other areas have appeared during recent years and a selected list of these is included in the references.

Acknowledgments

We wish to express our appreciation to the Emory University Research Committee for making funds available for field transportation. Also, to thank Capt. Garland Peyton and Dr. A. S. Furcron of the Georgia Division of Mines, Mining, and Geology for editorial assistance.

Method of Zonation

The Ordovician strata represents two distinct lithologic types and depositional environments. The eastern sediments are designated as the Near-Shore Facies and the remaining as the Offshore Facies.

The Near-Shore sediments have a thickness of 2300 feet and have been separated into eleven zones. All the areas of outcrop lying east of Taylor-White Oak Ridge fall into this classification.

The Offshore Facies comprise the rocks of the northern part of Rabbit Valley, Chickamauga Valley, Chattanooga Valley, and Lookout Valley. The thickness varies from 1400 to 2100 feet (including -12 and -13 Zone) and the strata are divisible into twenty-two units.

Occurring near the base of the upper Ordovician sequence in the Offshore Facies is a prominent bentonite layer which varies in thickness from a few inches to several feet and is underlain by green chert in those areas where limestone once occupied this position and subsequently became silicified. It is underlain by quartzite in the Near-Shore Facies. Since this marker is persistent and easily recognizable and since the ash fall from which it resulted seems to be time equivalent, it has been used as the primary datum plane. It is referred to in the following discussion as the zero bed and all units above it are assigned plus numbers and all units below it have been assigned minus numbers.

Although all zones have been given numbers in order to separate them from overlying and underlying strata, all the zones are not equally distinctive. Some are more distinctive because of their position between easily recognizable faunal and lithologic units than for their own lithologic and faunal characteristics. Many of the zones have been delimited on fossil evidence and others on lithology.

Description of Measured Sections

For uniformity all measured sections are presented from north to south in each strike belt and the strike belts are discussed from east to west. The location of any section in any strike belt may be determined from the index map of the entire area or from the index map on each strike belt section.

All strike belts of mappable units occur in valleys. The names used for the sections are the local valley names. The Mill Creek Strike Belt, because it is the easternmost one includes a section, No. 2, Hamilton Mountain, which actually is a short distance east of the area. The belts selected for this

work have been designated, from east to west, Mill Creek Valley, Rabbit Valley, Chickamauga Valley, Chattanooga Valley, and Lookout Valley.

Correlations along the strike belt are not easy and from one strike belt to another the difficulty increases. Correlations are troublesome because of the number of incomplete sections brought about by the effects of topography, weathering, structure, and human culture.

NEAR-SHORE FACIES

Introduction:

In the discussion of the two major subdivisions, the detailed sections are followed by a general description of each zone. Since few, if any of the sections, are complete this is the only manner in which the data could be presented in an understandable form.

The strata in this strike belt are composed essentially of siltstones and sandstones which have been involved in intense folding.

MILL CREEK STRIKE BELT SECTIONS

1—NEW HOPE CHURCH

10 miles northeast of Tunnel Hill on Varnell Road, 1000 feet east of New Hope Church, Tunnel Hill Quadrangle

ZONE	DESCRIPTION	THICKNESS
2	Sandstone, red, fine-grained, well-indurated in 8 to 12 inch layers. Interbedded thin, red siltstone	8.0
	6 inch layers interbedded with massive dark maroon siltstone, some of which shows green mottled areas	28.5
	Siltstone, dark maroon, massively bedded. Green mottled irregular areas present	44.5
<u> </u>	Siltstone, yellow, thinly laminated, alternating with thin layers of red fissile shale	20.0
	Siltstone, red, fissile, thinly laminated	41.0
	Siltstone, purplish maroon, calcareous with scatter-	
	ed irregularly shaped and sized areas of buff color	9.0
	Siltstone, yellow, thinly bedded, non-calcareous	3.0
	MEASURED THICKNESS	211.5
	2—HAMILTON MOUNTAIN	
	East-west road from Georgia Highway 71	
	five miles north of Dalton, Dalton Quadrangle	
	live miles north of Daiton, Daiton Quadrangle	
ZONE	DESCRIPTION	THICKNESS
	Sandstone, red, fine-grained, indurated; beds vary	
	in thickness from 2 to 8 inches in upper part. Some	
	slickensides and jointing developed	9.0
	• •	
+2	Unexposed interval, soil indicates derivation from	42.0
	sandstoneSandstone, fine-grained, red to purplish, indurated.	4 <i>4</i> .0
	Thin layers of interbedded siltstone	23.0
	Siltstone and shale, reddish to purple, mottled with occasional yellowish spots; thinly laminated. A fine-grained, buff sandstone 16 feet above the base	60.0

+ 1	Sandstone, medium-grained, yellow. The lower 1½ feet conglomeratic sandstone with well-rounded quartz pebbles, ranging from ½ to ¼ inch in diameter	4.0 39.0
0	Bentonite, yellowish brown, soft	1.5
	Shale, yellow, thinly laminated, weathers with red splotches Shale, yellow, top 2 feet massively bedded but unit is generally thinly laminated. Lower 2 feet is coarse	13.5
	sandstone with a 1 foot bed of conglomeratic sand- stone at its base. Shale, purplish red with irregular yellow splotches and with scattered layers of fine-grained sandstone	78.0
	in beds 8 to 10 inches thick. 18 inches of fine- grained yellow sandstone near the top	17.0
—1	Shale, purplish red, thinly laminated, mottled with yellowish gray splotches Unexposed Sandstone, yellowish gray. Lower 2 feet conglom-	$28.0 \\ 47.0$
	eratic with some quartz pebbles ½ inch diameter Shale, yellow, thinly laminated with a 2 foot bed of indurated medium-grained quartzitic sandstone at	4.0
	base	12.0
	Unexposed	258.0
2	Sandstone and shale alternating. Reddish brown. Upper 18 inches massive quartzitic sandstone Unexposed Sandstone, fine-grained, red, quartzitic. Beds 10 to 12 inches thick alternating with thinly laminated	49.0 28.0
	red siltstones	25.0
	Unexposed interval. Soil red sandstone and siltstone. Siltstone, red, thinly laminated	$193.0 \\ 29.0 \\ 15.0 \\ 63.0 \\ 12.0$
	Siltstone, yellowish-brown, with occasional layers of massively bedded, medium-grained, yellow sandstone	6.0
—3	Siltstone, chocolate brown to brick red, thinly laminated	65.0 7.0
	Siltstone, arenaceous, yellowish-gray, thinly bedded with some massive beds in upper part Siltstone, alternating reddish-and yellowish-gray,	8.0
	thinly laminated Siltstone, yellowish, thinly laminated Siltstone, red with interbedded yellowish layers, thinly laminated Unexposed	14.0 12.0 114.0 19.0
	Limestone, dark gray, crystalline	9.0
	MEASURED THICKNESS	1304.0

3-ROCKY FACE

East of village of Rocky Face, north of U. S. Highway 41, Tunnel Hill Quadrangle

ZONE	DESCRIPTION	THICKNESS
2	Sandstone, red, massive, fine-grained, well-indurated with numerous fractures filled with quartz. Occasional thin layers of red siltstone about 1 inch	<i>e</i> o =
	thick	63.5 197.0
	UnexposedSiltstone, red, calcareous, massive beds	34.5
	Unexposed	84.6
	Siltstone, red, calcareous, massive beds, strong cleavage developed	40.6
— 3	Calcilutite, light gray, massively bedded; purplish	
	mottling near top. Strong cleavage	13.8
	UnexposedCalcilutite, buff gray, thinly bedded, silty	51.5 32.0
	Unexposed	223.0
	Siltstone, dark brown, dense, massively bedded Unexposed Siltstone, red, yellow splotches, calcareous, massive-	3.0 23.0
	Siltstone, red, yellow splotches, calcareous, massively bedded	42.0
 5	Unexposed	74.4
	Siltstone, red with vellow splotches	5.0
	UnexposedSiltstone, red, thinly laminated, fissile, partly cov-	24.5
	Siltstone, red, thinly laminated, fissile, partly covered by Knox dolomite residuum	20.5
	MEASURED THICKNESS	932.9
	4—MILL CREEK	
	Along U. S. Highway 41 through Mill Creek Gap).
	Tunnel Hill Quadrangle	•
ZONE	DESCRIPTION	THICKNESS
20112		11110211200
	Siltstone, yellow, thinly laminated, leaches easily to a lighter color	30.5
+1	Quartzite, light cream, coarse-grained, well-indurated	i 3.0
	Siltstone, light gray to buff, massively bedded	5.0
	Siltstone, red, massively bedded	1.0
	Siltstone, dark maroon, thinly laminated with yel-	1.5
	lowish green splotches	3.0
		
0	Bentonite, buff to gray	2.0
	Quartzite, light gray, fine-grained, well-indurated Siltstone, red, some beds show greenish splotches,	2.4
	unevenly bedded	48.3
1	Unexposed	150.0
	stone randomly scattered through section	29.3

11

1045.8

62.0

 2 stone beds near top
 62.2

 Unexposed
 171.1

 Sandstone, red, massive, fine-grained, well-indurated with occasional layers of red siltstone 1 inch thick
 10.0

 Unexposed
 73.0

 3 Siltstone, red, thinly bedded, fissile
 89.5

Unexposed 105.0
Siltstone, red, thinly bedded, fissile 101.0

- 4 Limestone, light tan, silty, massively bedded. Scattered thin beds of chert 31.5

5—DUG GAP Along Dug Gap Road across Rocky Face Mountain, Villanow Quadrangle

MEASURED THICKNESS _____

DESCRIPTION ZONETHICKNESS +5Siltstone, red, dense, thinly bedded 2 to 6 inches. 41.511.8 Unexposed 16.8 Siltstone, yellow to gray, slightly calcareous. A fossil horizon occurs near the middle 29.4Siltstone, yellow, calcareous, layers 2 to 4 inches thick 23.8 Siltstone, yellow, weathered, small brachiopods present_ +328.2114.0 Unexposed _____ Siltstone, yellow, weathers to red, thinly laminated..... 31.4 Unexposed ______Sandstone, red, massive, layers 6 to 24 inches, interbedded with red, arenaceous siltstone mottled yellow _____ +232.0 12.5 Siltstone, red to yellow, massive, well-indurated; slightly variegated _____ 52.3Unexposed _____ 7.5Siltstone, dark red, dense, variegated green 11.7Unexposed _____ 42.0 + 1 Siltstone, red to yellow, thinly laminated and weathered 73.0 20.0Unexposed Siltstone, yellow, thinly laminated, weathered 51.0 Unexposed 17.5 Siltstone, yellow, thinly laminated, weathered 31.3 83.5 Unexposed Quartzite, light tan, fine-grained, well-indurated. 3.0 0 Bentonite, yellowish-brown, soft 1.0

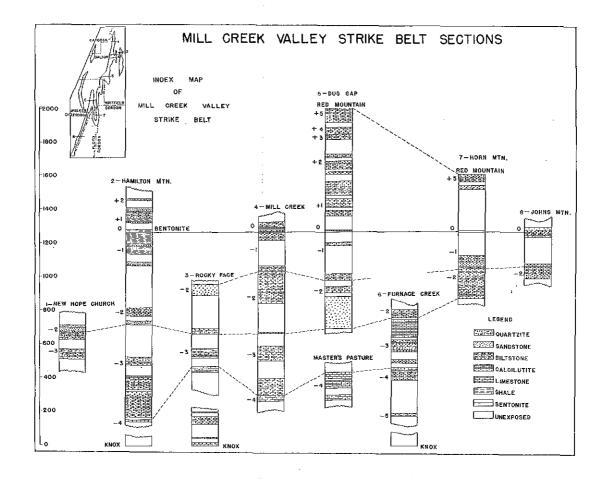
Unexposed _____

— 1	Siltstone, red, thinly laminated, weathered with an occasional yellow layer. Red, fine-grained sandstone near baseUnexposed	20.2 160.0 41.5
	Unexposed Siltstone, red, massive, highly jointed. Lower 1 inch	40.0
	fine-grained red sandstone	37.0
_2	Unexposed Sandstone, red, fine-grained, massive, well-indurated; interbedded with dark red thinly laminated siltstone. Gray mottling in lower 3 feet.	20.2 244.8
	MEASURED THICKNESS	1360.9
	5-MASTER'S PASTURE	
	200 yards south of Mill Creek Cemetery and west of Forest Boundary Road, Villanow Quadrangle	
ZONE	DESCRIPTION TH	ICKNESS
	Calcilutite, dark red, argillaceous, massive. Breaks up	
	into shards upon weathering	$66.0 \\ 9.4$
	Limestone, dark gray, crystalline	5.7
_ 4	Calcilutite, dark brown, vaughanitic	4.5
	Hneynosed	39.0
	Calcilutite, red to gray, argillaceous; some layers coarsely crystalline. Fossil zones at 5 feet and 10	
	feet respectively above the base	29.0
	MEASURED THICKNESS	153.6
	6—FURNACE CREEK	
	Along east-west road 3 miles southeast of Villanow	
and	one-quarter mile north of Furnace Creek, Villanow Qua	irangle
ZONE	DESCRIPTION TH	ICKNESS
	Siltstone, red, calcareous, thinly bedded, and mottled	18.0
_2	Siltstone, red, slightly calcareous, thinly bedded	8.0 24. 0
	Calcilutite, gray, argillaceous	1.0
	Calcilutite, gray, argillaceous	0.9
	mottling in red beds Calcilutite, buff-gray, argillaceous, strong cleavage	9.8
	developed	102.0
· — 3	Unexposed	16.0
	Calcilutite huff-gray, argillaceous	1.0
	Siltstone, red and yellow, thinly bedded with occa- sional calcilutite layers	68.0
	Unexposed Siltstone, red, thinly laminated, fissile	47.0
	Siltstone, red, thinly laminated, fissile	21.0
	Unexposed	28.5
— 4	Calcilutite, buff-gray; strong cleavage	21.5
	Siltstone, dark maroon, dense and massively bedded,	21.5
	calcareous Siltstone, light red, thinly bedded, fissile, calcareous	30.0

	MIDDLE & UPPER ORDIVICIAN OF NORTHWEST GEORGIA	. 13
	Unexposed	199.5
— 5	Siltstone, gray at top to mottled red below; massively bedded Unexposed	. 18.2 . 178.0
-		
	MEASURED THICKNESS	. 813.0
	7—HORN MOUNTAIN East-west road across Horn Mountain from Sugar Vall Catoosa Quadrangle	ey,
ZONE	DESCRIPTION TI	TICKNESS
	Siltstone, dark brown, thinly bedded; with occasional arenaceous siltstone layers from 4 to 6 inches thick	42.5 23.5
+ 5	Siltstone, dark reddish brown mottled yellow. Occasional thin yellow layers	1.5
+4	Siltstone, yellow, thick beds	3.0 21.0
+3,	+2, +1 Unexposed	245.0
0	Sandstone, medium-grained, yellow, massive with coarse-grained conglomeratic lower bed in which quartz pebbles up to ¼ inch in diameter occur. Bentonite, lower part unexposed	1.5
	Unexposed	132.0
—1	Sandstone, fine-grained, yellow, massive layers up to 12 inches interbedded with thin layers of dark red siltstone from 2 to 6 inches thick Unexposed Sandstone, red, massive, fine-grained Siltstone, red, dense, thin to massive beds	$\begin{array}{cc} 2.0 \\ 22.0 \end{array}$
	Sandstone, red, fine-grained. Some beds are as much as 12 inches thick; interbedded with dark red, thinly bedded siltstone showing yellow mottling	119.0
2	Siltstone, dark red with occasional layers mottled greenish-gray Siltstone, red, thinly bedded Siltstone, alternating red and yellow layers, all thinly bedded	5.0
	MEASURED THICKNESS	
	8—JOHNS MOUNTAIN Along Dunaway Gap Road across Johns Mountain, Catoosa Quadrangle	
ZONE	DESCRIPTION TE	IICKNESS
+ 1	Limestone, dark gray, crystalline, sparsely fossiliferous Limestone, dark gray, silty, laminated; numerous bryozoa and brachiopods poorly preserved and unidentifiable Limestone, dark gray, silty, fossiliferous Sandstone, brown, medium-grained Siltstone, calcareous with arenaceous thin layers	12.0 2.3 1.5

14 GEORGIA GEOLOGICAL SURVEY BULLETIN 66

0	Sandstone, light tan, fine-grained, well-indurated, thick beds Bentonite, buff Sandstone, yellowish-gray, fine-grained, uniform texture	4.0 1.3 4.0
	Siltstone, alternating red and yellow layers, arenaceous Sandstone, yellow, fine-grained Siltstone, red, indurated	5.0 0.3 1.5
—1	Sandstone, pale yellow, soft and friable	2.3 7.0 155.0 16.0
2	Siltstone, red, thinly bedded	72.0
• —	MEASURED THICKNESS	288.5



GENERAL DESCRIPTION OF NEAR-SHORE ZONES

Zone +5

Thickness:

60 to 70 feet.

Description:

Zone +5 is the upper-most zone in the Ordovician rocks of the Mill Creek Valley Strike Belt. It lies immediately beneath the Silurian Red Mountain Formation. The contact with the Red Mountain has been taken at the first group of massively bedded sandstones. These sandstones represent perhaps a transition zone between the Ordovician and the Silurian but in the absence of paleontological and lithological evidence the authors have taken this as the arbitrary top of Zone +5.

The top 40 feet of the zone is composed of yellow to gray, thinly bedded, arenaceous siltstones. The remainder of the zone is composed of yellow siltstones with scattered interbedded arenaceous layers. No fossils occur.

Location of Outcrops:

- 1) Along the Dug Gap Road about 600 feet below the crest of Rocky Face Mountain, Villanow Quadrangle.
- 2) Near the crest of Horn Mountain along the east-west road from Sugar Valley, Georgia, Villanow Quadrangle.

Zone +4

Thickness:

The thickness varies from 53 feet in the Dug Gap Section to 24 feet in the Horn Mountain Section.

Description:

The zone is composed entirely of yellow to yellowish-brown calcareous siltstone in beds 2 to 4 inches in thickness. Whole specimens and fragments of brachiopods occur in a restricted

horizon near the middle of the zone. None of the fragments are identifiable.

Location of Outcrops:

- 1) Along Dug Gap Road over Rocky Face Mountain, Villanow Quadrangle.
- 2) Along the east-west road over Horn Mountain running westward from Sugar Valley, Georgia, Villanow Quadrangle.

Fossils:

Brachiopods:

Hebertella sp.
Hesperorthis tricenaria (Conrad)
Orthorhynchula sp.
Platystrophia sp. (?)
Zygospira modesta (Hall)

Zone +3

Thickness:

28 feet.

Description:

At the only exposure of this zone it is composed of thinly bedded, yellow siltstone. A few beds are calcareous. Near the bottom of the zone there is a well-defined fossil horizon made up of fragments of unidentifiable brachiopods.

Location of Outcrops:

1) Along the Dug Gap Road over Rocky Face Mountain. Villanow Quadrangle.

Zone +2

Thickness:

Approximately 73 feet.

Description:

In the northern part of the strike belt, on Hamilton Mountain, the top of the zone is marked by a fine-grained yellowish

sandstone in beds 2 to 8 inches thick which show slickensides along the bedding planes. To the south, at Dug Gap, the upper part of this zone is composed of thinly bedded, arenaceous, yellowish siltstone.

The middle part of the zone is not exposed.

The lower third of the zone is made up of red, massive sandstone interbedded with red to reddish-purple arenaceous siltstone showing mottling with yellowish spots. No fossils occur in this zone.

Location of Outcrops:

- 1) On the east-west road across Hamilton Mountain which connects Georgia Highway 71 with the north-south road just east of Rocky Face Mountain, Dalton Quadrangle.
- 2) Along Dug Gap Road across Rocky Face Mountain, Villanow Quadrangle.

Zone +1

Thickness:

Thickness varies from 105 feet at Hamilton Mountain on the north to 400 feet at Dug Gap on the south. Thickening, in general, occurs from north to south in this strike belt.

Description:

The upper one-fourth of the zone is composed of red to yellow siltstone with an occasional mottled bed showing purplish splotches. A fine-grained, buff-colored sandstone occurs about 45 feet below the top of the zone.

The middle part of the zone at Hamilton Mountain is composed of red siltstone with a bed of conglomeratic sandstone 2 feet thick at its base. At Dug Gap the conglomeratic bed is absent.

The lower half of the zone is composed of red and yellow alternating beds of thinly laminated siltstone. About 5 feet above the base occurs a fossil horizon containing both identifiable and unidentifiable fragments of brachiopods and bryozoa. Farther south on Johns Mountain this part of the zone

thins considerably and changes from siltstone to silty limestone. The fossil horizon occurs here about 3 feet above the base of the zone.

The lowest member of the zone is a bed of medium-grained yellowish sandstone about 2 to 4 feet thick. In some sections small pebbles randomly scattered through it give it a lose conglomeratic texture.

Location of Outcrops:

- 1) On Hamilton Mountain along the east-west road connecting Georgia Highway 71 with the north-south road just east of Rocky Face Mountain, Dalton Quadrangle.
- 2) On Dug Gap Road over Rocky Face Mountain, Villanow Quadrangle.
 - 3) On Johns Mountain along the Dunaway Gap Road.

Fossils:

Brachiopods:

Ancistrorhyncha costata (Ulrich & Cooper)
Camarotoechia sp.
Orthorhynchula linneyi (James)
Rhynchotrema increbescens (Hall)
R. minnesotensis (Sandeson)
Sowerbyella sp.
Zygospiro recurvirostris (Hall)

Zone 0

Thickness:

From 2 to 4 feet.

Description:

The 0 Zone is a bed of bentonite of fairly uniform thickness which is not associated with chert in this strike belt as it is in the strike belts to the west.

The bentonite is yellowish-brown to yellowish-green in color, of fine texture with minute flakes of biotite generously scattered through it and an occasional fragment of feldspar.

Location of Outcrops:

- 1) On Hamilton Mountain along east-west road from Georgia Highway 71 to north-south road just east of Rocky Face Mountain, Dalton Quadrangle.
- 2) Along U. S. Highway 41 near the site of Hassler's Mill. (Mill destroyed by fire in 1955.), Tunnel Hill Quadrangle.
- 3) Along Dug Gap Road over Rocky Face Mountain, Villanow Quadrangle.
- 4) On Horn Mountain along the east-west road from Sugar Valley, Georgia, Villanow Quadrangle.
- 5) Near the crest of Johns Mountain along the Dunaway Gap Road.



Figure 1. Bentonite overlying massive quartzite in roadcut of U. S. Highway 41 at Hassler's Mill.

Zone -1

Thickness:

The average thickness of Zone —1 is 220 feet. The greatest thickness being in the Dug Gap Section and the least thickness on Johns Mountain.

Description:

The zone is predominantly composed of red and yellow

siltstone which alternate with irregularity. The top of the zone is marked in the north and south ends of the strike belt by a 4 foot bed of yellowish sandstone; in the central part of the strike belt the sandstone is replaced by a bed of arenaceous siltstone. In the Hamilton Mountain and Mill Creek Sections, a fossil horizon occurs in a yellow siltstone about 20 feet below the top of the zone. Weathering, however, has made identification of fossils very difficult. Scattered through the zone in the northern and southern parts are three or four thin beds of yellowish-gray sandstone which may or may not contain small scattered quartz pebbles.




Figure 2. Jointing in siltstone of —1 Zone in roadcut of U. S. Highway 41 west of Hassler's Mill.

Location of Outcrops:

- 1) On Hamilton Mountain along the east-west road from Georgia Highway 71 to the north-south road just east of Rocky Face Mountain, Dalton Quadrangle.
- 2) Along U. S. Highway 41 just south of the site of Hassler's Mill, Tunnel Hill Quadrangle.
- 3) On Horn Mountain along east-west road from Sugar Valley, Georgia, Villanow Quadrangle.
 - 4) On Johns Mountain along the Dunaway Gap Road.

Fossils:

Brachiopods:

Camarotoechia sp. (?) Sowerbyella sp. (?)

Zone -2

Thickness:

The average thickness of Zone —2 is 378 feet. Complete zones are found in four of the measured sections and partial thicknesses occur in three others.

The zone is composed predominantly of red siltstone with thin and massive beds. When thin bedded an occasional yellowish bed will occur but when massive the yellow beds are absent.

Generally the zone will show several thin beds of brown



Figure 3. Sandstone layer in —2 Zone on west side of Rocky Face Mountain at Dug Gap.

to deep red sandstone. Near the sandstone beds the siltstone shows an increase in sandy material. No fossils are found in this zone.

Location of Outcrops: Complete sections occur.

- 1) On Hamilton Mountain along east-west road from Georgia Highway 71 to the north-south road just east of Rocky Face Mountain, Dalton Quadrangle.
- 2) On Rocky Face Mountain along Dug Gap Road, Villanow Quadrangle.
- 3) Along road going east from the village of Rocky Face, Tunnel Hill Quadrangle.
- 4) Along U. S. Highway 41 about one-fourth mile south of the site of Hassler's Mill, Tunnel Hill Quadrangle.

Zone ---3

Thickness:

The thickness of the zone varies from 265 feet at Furnace Creek to 557 feet at Hamilton Mountain. The average thickness is 396 feet.

Description:

On the Hamilton Mountain, New Hope Church, and Mill Creek Sections, all in the northern part of the strike belt, the zone is made up entirely of siltstone and arenaceous siltstone. Colors range from yellowish, to reddish- to chocolate-brown. Bedding varies from thin to massive. East of the village of Rocky Face the lower siltstone is replaced by gray calcilutite. At Furnace Creek calcilutite replaces the siltstone in the middle and upper portions of the zone.

No fossils are found in the zone.

Location of Outcrops:

- 1) Near New Hope Church about 4 miles north of Dalton, Georgia.
- 2) On Hamilton Mountain along east-west road from Georgia Highway 71 to north-south road just east of Rocky Face Mountain, Dalton Quadrangle.

- 3) Off of a county road running east from the village of Rocky Face, Tunnel Hill Quadrangle.
- 4) Along U. S. Highway 41 about 1 mile south of Hassler's Mill site, Tunnel Hill Quadrangle.
- 5) Along east-west road which crosses Horn Mountain and East Armuchee Valley about one-fourth mile north of Furnace Creek, Villanow Quadrangle.

Zone —4

Thickness:

Zone —4 is 101 feet thick in the Furnace Creek Section and 182 feet in the Master's Pasture Section. No complete thickness of the zone occurs, perhaps because of the solubility of the rock comprising it.

Description:

In the Master's Pasture Section the rock is for the most part argillaceous calcilutite with both thin and massive beds. The colors range from gray to brownish-gray to red and maroon. Seventy-five feet from the top of the zone is an upper **Solenopora** horizon. Two lower horizons of **Solenopora** occur at 5 feet and 10 feet above the bottom of the zone.

In the Furnace Creek Section, which lies several miles south of Master's Pasture, the rocks are buff to gray calcilutite and light red to maroon calcareous siltstone. Both thin and massive beds occur. No fossils appear in the Furnace Creek Section.

Location of Outcrops:

- 1) The Master's Pasture Section lies west of the Dug Gap Road and in the flats west of Rocky Face Mountain, Villanow Quadrangle.
- 2) The Furnace Creek Section along an east-west road which crosses Horn Mountain and East Armuchee Valley, Villanow Quadrangle.

Fossils:

Alga:

Solenopora sp.



Figure 4. Red argillaceous calcilutite in Master's Pasture west of Dug Gap Road.

Zone -5

Thickness:

The only occurrence of Zone —5 shows an exposed thickness of 18 feet of massively bedded, gray siltstone. The covered portion of the zone amounts to 277 feet which, because of soil texture and color, is thought to be derived from essentially the same material as the exposed rock. The bottom of this zone is at the contact with the Knox Formation. No fossils occur.

Location of Outcrop:

1) In the Furnace Creek Section along an east-west road which crosses Horn Mountain and East Armuchee Valley, Villanow Quadrangle.

OFFSHORE FACIES

Introduction:

The Ordovician limestone facies extend westward from Rabbit Valley through Lookout Valley. Although individual horizons show considerable variation from one area to another, the overall stratigraphy is remarkably uniform.

The data are presented in the same manner as previously for Mill Creek Valley. Zone —12 and —13 are included in the measured sections and general descriptions although they do not rightfully fit into the problem. Zone —12 and —13 (Newala of former nomenclature) correlate with the upper Knox of Tennessee and Alabama. They have a distinctive, uniform lithology, however, and have been used as a lower datum plane.

RABBIT VALLEY STRIKE BELT SECTIONS

1—FRIENDSHIP CHURCH

East and west of Georgia Highway 151, 4 miles north of Ringgold, Ringgold Quadrangle

ZONE	DESCRIPTION	THICKNESS
+1	Siltstone, reddish-yellow, slightly calcareous with stringers of white to pink calcite	20.0
0	Bentonite with associated greenish-gray chert	1.6
	Unexposed	20.0
—1	Limestone, dense, medium gray, thinly bedded with greenish argillaceous partings	
—2	Calcilutite, light gray, crystalline in beds 8 to 18 inches thick	10.7
—3	Unexposed	58.7
-4	Limestone, medium gray, coarsely crystalline, fossiliferous. Weathers to thin shards	
—5	Calcilutite, light gray, very argillaceous, mottled; massive beds weathers into small rounded shards	15.5
6	Poorly exposed to unexposed	58. 5
 7	Limestone, very light gray, coarsely crystalline in beds 8 to 18 inches thick. Scattered layers of dark gray calcilutite. Fossils abundant in some layers	14.7

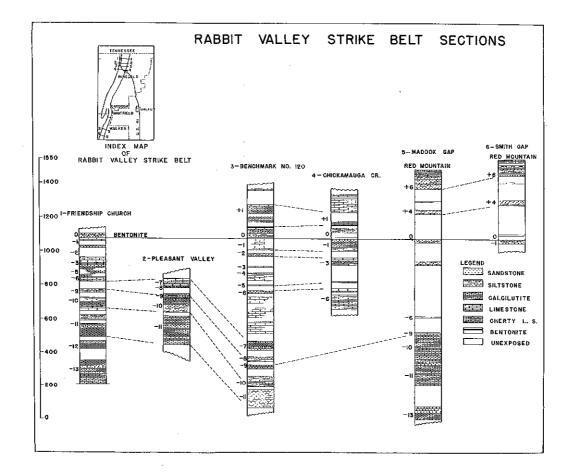
<u>-</u> 9	Calcilutite, gray, massively bedded with thin laminations and showing small amount of secondary buff-colored chert	12.6
	Calcilutite, dark gray, medium bedded, argillaceous with black chert nodules and thin cobbly bedding near top	22.0
—10	Calcilutite, dark gray, medium bedded, highly argillaceous; numerous fossil fragments	47.5
	Unexposed	
	Calcilutite, dark gray, highly argillaceous; some fossil layersCalcilutite, dark gray, dense, thinly bedded	84.0 10.1
—11	Calcilutite, dark gray, dense, massively bedded	7.0 34.0
	Calculatite, black, thinly bedded, slightly crystalline	31.0
	MEASURED THICKNESS	372.5
	3—BENCHMARK 120 East-west across Georgia Highway 151, just north of Benchmark 120, Ringgold Quadrang	1-
	just north of Benchmark 120, Kinggold Quadrang	tie
ZONE		THICKNESS
+2	Limestone, gray, massive, fossiliferous	15.1 83.5
	Limestone, dark gray, massively bedded	12.2
+1	Calcilutite, medium gray, silty; weathers to rounded	
	outcrops	
	outcrops Unexposed Calcilutite, medium-gray, silty Unexposed	15.0 33.5
	Unexposed Calcilutite, medium-gray, silty Unexposed Calcilutite, mottled brown and green Limestone, gray, silty	15.0 33.5 31.5 31.5 3.3 4.0
	Unexposed Calcilutite, medium-gray, silty Unexposed Calcilutite, mottled brown and green Limestone, gray, silty Siltstone, red, thinly bedded	15.0 33.5 31.5 31.5 4.0 22.3
	Unexposed Calcilutite, medium-gray, silty Unexposed Calcilutite, mottled brown and green Limestone, gray, silty Siltstone, red, thinly bedded Limestone, gray, silty Siltstone, red, thinly laminated	15.0 33.5 31.5 3.3 4.0 22.3 1.0 7.0
0	Unexposed Calcilutite, medium-gray, silty Unexposed Calcilutite, mottled brown and green Limestone, gray, silty Siltstone, red, thinly bedded Limestone, gray, silty Siltstone, red, thinly laminated Calcilutite, mottled brown and green Calcilutite, gray, mud cracks, pink calcite stringers	15.0 33.5 31.5 31.5 3.3 4.0 22.3 1.0 7.0 3.3
0	Unexposed Calcilutite, medium-gray, silty Unexposed Calcilutite, mottled brown and green Limestone, gray, silty Siltstone, red, thinly bedded Limestone, gray, silty Siltstone, red, thinly laminated Calcilutite, mottled brown and green Calcilutite, gray, mud cracks, pink calcite stringers in joints Unexposed	15.0 33.5 31.5 3.3 4.0 22.3 1.0 7.0 3.3 6.5 6.6
0	Unexposed Calcilutite, medium-gray, silty Unexposed Calcilutite, mottled brown and green Limestone, gray, silty Siltstone, red, thinly bedded Limestone, gray, silty Siltstone, red, thinly laminated Calcilutite, mottled brown and green Calcilutite, gray, mud cracks, pink calcite stringers in joints	15.0 33.5 31.5 3.3 4.0 22.3 1.0 7.0 3.3 6.5 6.6 2.5
0	Unexposed Calcilutite, medium-gray, silty Unexposed Calcilutite, mottled brown and green Limestone, gray, silty Siltstone, red, thinly bedded Limestone, gray, silty Siltstone, red, thinly laminated Calcilutite, mottled brown and green Calcilutite, gray, mud cracks, pink calcite stringers in joints Unexposed Bentonite	15.0 33.5 31.5 3.3 4.0 22.3 1.0 7.0 3.3 6.5 6.6 2.5 0.8
——————————————————————————————————————	Unexposed Calcilutite, medium-gray, silty Unexposed Calcilutite, mottled brown and green Limestone, gray, silty Siltstone, red, thinly bedded Limestone, gray, silty Siltstone, red, thinly laminated Calcilutite, mottled brown and green Calcilutite, gray, mud cracks, pink calcite stringers in joints Unexposed Bentonite Green chert Limestone, gray, coarsely crystalline Unexposed	15.0 33.5 31.5 3.3 4.0 22.3 1.0 7.0 3.3 6.5 6.6 2.5 0.8
	Unexposed Calcilutite, medium-gray, silty Unexposed Calcilutite, mottled brown and green Limestone, gray, silty Siltstone, red, thinly bedded Limestone, gray, silty Siltstone, red, thinly laminated Calcilutite, mottled brown and green Calcilutite, gray, mud cracks, pink calcite stringers in joints Unexposed Bentonite Green chert Limestone, gray, coarsely crystalline Unexposed Limestone, gray, silty, medium bedded Unexposed	15.0 33.5 31.5 3.3 4.0 22.3 1.0 7.0 3.3 6.5 6.6 2.5 0.8 6.5 77.5
——————————————————————————————————————	Unexposed Calcilutite, medium-gray, silty Unexposed Calcilutite, mottled brown and green Limestone, gray, silty Siltstone, red, thinly bedded Limestone, gray, silty Siltstone, red, thinly laminated Calcilutite, mottled brown and green Calcilutite, gray, mud cracks, pink calcite stringers in joints Unexposed Bentonite Green chert Limestone, gray, coarsely crystalline Unexposed Limestone, gray, silty, medium bedded Unexposed Calcilutite, brown, dense	15.0 33.5 31.5 3.3 4.0 22.3 1.0 7.0 3.3 6.5 6.6 2.5 0.8 6.5 77.5 2.0 10.0 1.0
——————————————————————————————————————	Unexposed Calcilutite, medium-gray, silty Unexposed Calcilutite, mottled brown and green Limestone, gray, silty Siltstone, red, thinly bedded Limestone, gray, silty Siltstone, red, thinly laminated Calcilutite, mottled brown and green Calcilutite, gray, mud cracks, pink calcite stringers in joints Unexposed Bentonite Green chert Limestone, gray, coarsely crystalline Unexposed Limestone, gray, silty, medium bedded Unexposed	15.0 33.5 31.5 3.3 4.0 22.3 1.0 7.0 3.3 6.5 6.6 2.5 0.8 6.5 77.5 2.0 10.0 1.0 5.5
——————————————————————————————————————	Unexposed Calcilutite, medium-gray, silty. Unexposed Calcilutite, mottled brown and green Limestone, gray, silty. Siltstone, red, thinly bedded. Limestone, gray, silty. Siltstone, red, thinly laminated Calcilutite, mottled brown and green Calcilutite, gray, mud cracks, pink calcite stringers in joints Unexposed Bentonite Green chert Limestone, gray, coarsely crystalline Unexposed Limestone, gray, silty, medium bedded Unexposed Calcilutite, brown, dense. Unexposed Limestone, brownish-gray, silty; some fossils. Unexposed	15.0 33.5 31.5 3.8 4.0 22.3 1.0 7.0 3.3 6.5 6.6 2.5 0.8 6.5 77.5 2.0 10.0 1.0 5.5 1.0
——————————————————————————————————————	Unexposed Calcilutite, medium-gray, silty Unexposed Calcilutite, mottled brown and green Limestone, gray, silty Siltstone, red, thinly bedded Limestone, gray, silty Siltstone, red, thinly laminated Calcilutite, mottled brown and green Calcilutite, gray, mud cracks, pink calcite stringers in joints Unexposed Bentonite Green chert Limestone, gray, coarsely crystalline Unexposed Limestone, gray, silty, medium bedded Unexposed Calcilutite, brown, dense Unexposed Limestone, brownish-gray, silty; some fossils.	15.0 33.5 31.5 3.3 4.0 22.3 1.0 7.0 3.3 6.5 6.6 2.5 0.8 6.5 77.5 2.0 10.0 1.0 5.5 1.0 54.5 3.0

	MIDDLE & UPPER ORDIVICIAN OF NORTHWEST GEORGIA	29
	Calcilutite, dark gray to brownish-gray	3.7
	Unexposed	11.6
	Limestone, gray, coarsely crystalline, fossiliferous	2.0
-4		
	of gray crystalline limestone and chert.	16.2
	Limestone, gray, silty with thin, tan chert stringers	7.8
	Unexposed Limestone, gray, argillaceous	28.0
	· · · · · · · · · · · · · · · · · · ·	
5 	Unexposed	
	Calcilutite, gray, argillaceous	6.5
	Calcilutite, gray, massive, even-textured	2.3
	Unexposed	19.0
6	Limestone, gray, massively bedded with scattered	
	yellow silt splotches	27.0
	Unexposed	203.0
	Calcilutite, gray, dense	
	Unexposed	49.5
•	Limestone, gray to black	2.0
	Calcilutite, brown to black, thinly bedded	18.0
<u></u> 7		8.8
	Calcilutite, black, massively bedded with silt stringers	15.5
	UnexposedCalcilutite, black, massively bedded	39.0
	Calcilutite, black, massively bedded	15.6
	Limestone, gray with calcite "eyes"	12.2
—8	Calcilutite, dark gray	5.0
v	Unexposed	18.6
9	Calcilutite, brown with white to clear calcite "eyes"	13.0
	Limestone, gray, silty, thinly bedded; mud cracks;	
	thin alternating light and dark laminae	2.6
	Unexposed	44.0
	Siltstone, alternating red and yellow, thinly bedded, slightly calcareous	21.0
10	Limestone, gray, silty with abundant mud cracks	12.7
	Calcilutite, black to gray alternating with limy siltstone	10.6
	Limestone, dark brown, thinly bedded, silty	15.6
	Unexposed	10.8
11	Siltstone, red and yellow, thinly bedded; the red beds more resistant to weathering	110.5
_	MEASURED THICKNESS	1263.6
	4—CHICKAMAUGA CREEK	
	1 mile north of Ringgold,	
eastv	ward from meander in Chickamauga Creek, Ringgold Quad	drangle
ZONE	DESCRIPTION THE	ICKNESS
	Limestone, medium gray, silty with calcite string-	
	ers; fossil horizon	12.5
	Unexposed	10.0
	Limestone, gray, silty, weathers to small pebbles;	
	fossils abundant 40 feet above base	6 5.0

+1	Limestone, gray, crystalline with stringers of silt present	8.5
	Unexposed	47.0
	Limestone, gray, silty	3.0
	UnexposedLimestone, gray, fine-grained	6.0 2.0
	Unexposed	5.0
	Limestone, gray, silty	5.0
-	Green chertUnexposed	
0	Siltstone, brown, calcareous	27.4
	Unexposed	
	Bentonite, yellowish brown	
	Calcilutite, gray-brown alternating with beds of crystalline gray limestone	45.2 7.5
1	Limestone, gray, fine-grained	5.5
_	Limestone, pinkish-grav, coarsely crystalline	4.1
	Limestone, brownish-gray, silty	8.3
 2	Unexposed	38.7
—3	Limestone, medium gray, coarsely crystalline, fos- siliferous; alternating with 6 inch layers of silty	
	limestone	43.0
	Unexposed	
—4	Limestone, light gray, crystalline with calcite stringers. A 12 inch bed of brown calcilutite 3 feet	
	above baseUnexposed	6.9 36.5
	Limestone, brown, silty	5.8
	Limestone, light gray, crystalline, fossiliferous	2.0
	Calcilutite, brownish-gray	
	Unexposed	10.0
5 	Limestone, pinkish-gray, coarsely crystalline, mas- sively bedded	6.1
6	Limestone, gray, thinly bedded, silty, fossiliferous; weathers with knobby surface	74.0
	MEASURED THICKNESS	649.3
	5—MADDOX GAP	
	Along Lookout Scenic Highway	
	across Taylor Ridge at Maddox Gap, Catlett Quadrar	gle
ZONE	DESCRIPTION	THICKNESS
20112	Base of Red Mountain Formation	
-	Sandstone and siltstone, red	7.9
	Siltstone, bluish, slightly arenaceous	11.5
	Sandstone, coarse with argillaceous lenses	1.0
± 6	Siltstone, bluish, greenish-yellow, and red. Mas-	
, •	sively bedded, slightly calcareous	27.5
	Siltstone, thinly bedded, red and yellow, fossilifer-	60.5
	ous in lower part Unexposed	
	x ····	

	Limestone, red and yellow mottled, argillaceous and fossiliferous	6.0
+4	Unexposed	44.0
	Siltstone, yellow, thinly bedded	
-	Unexposed	
0	Bentonitic clay, poorly exposed	1.5 126.5
	Unexposed Siltstone, red and yellow, thinly laminated	25.0
	Unexposed	301.0
—6	Limestone, dark gray, argillaceous Unexposed	1.0 88.0
8	Limestone, brown-gray	7.0
9	Calcilutite, yellowish-gray with yellow argillaceous partings	49.0
10	Calcilutite, blue-gray; weathers to highly calca- reous siltstone with alternate layers of red and yel- low color	41.0
	low color Calcilutite, blue, argillaceous with yellowish mottling. "Fossil hash" and mud cracks common	78.0
	Calcilutite, very dark gray, massive.	19.5
—11	Calcilutite, tan, argillaceous, thinly bedded	31.0
	Calcilutite, blue-gray, with much fossil debris	94.0
	Unexposed	124.0
13	Calcilutite, tan, argillaceous, massive	. 35.0
	Calcilutité, mottled purple, red, yellow, and green; evenly bedded	39.0
	MEASURED THICKNESS	. 1455.9
	6—SMITH GAP	
A	long secondary road one-half mile north of Goodram Cem off of old Alabama Road, Catlett Gap	netery
ZONE	DESCRIPTION	HICKNESS
	Base of Red Mountain Formation	
 -	Siltstone, yellowish-brown, thinly bedded	. 2.5
+7	Sandstone, yellowish-brown, medium-grained, thinly	
	bedded	. 2.0 . 8.5
	Unexposed	16.2
	Sandstone, yellow, coarse-grained, massively bedded	4.0
	Siltstone, yellow, thinly bedded	. 4.5
	Limestone, reddish-brown, argillaceous Unexposed	. 3.8 . 2.9
+6	Siltstone, red, massively bedded	4.0
	Unexposed	$20.0 \\ 4.7$
	Unexposed	9.8
	Siltstone, yellow, thinly bedded, fossiliferous	
	Limestone, dark gray, argillaceous, fossiliferous	0.5

	Unexposed	36.6
+5	Limestone, red, mottled with blue and yellow, massively bedded	4.0
+4, +5	Unexposed Siltstone, yellow, mottled with red	101.1 29.0
+2, +1	Unexposed	174.4
	Orthoquartzite	1.0
0	Siltstone, yellow, massively bedded; 1 foot chert at base Siltstone, yellow and red, calcareousBentonite with green chert at base	$6.2 \\ 14.0 \\ 1.5$
—1	Siltstone, red and yellow, thinly bedded	22.0
	MEASURED THICKNESS	479.9



CHICKAMAUGA VALLEY STRIKE BELT SECTIONS

1—BETHEL CHURCH

East of Old Bethel Church approximately two miles east of McLemore Cove Road, Kensington Quadrangle

ZONE		THICKNESS
	Limestone, dark gray, crystalline, massively bedded	28.4
+5	Calcilutite, dark gray, argillaceous; very fossili- ferous with bryozoa predominant. Outcrops poor	23.4
	Unexposed	13.2
	Limestone, medium to dark gray; very fossiliferous. Some secondary chert Limestone, black, coarsely crystalline	2.3 12.5
+3	Calcilutite, medium gray, thinly laminated Limestone, dark gray, crystalline, fossil debris Calcilutite, thinly laminated, light buff and yellow alternating	1.0
	Calcilutite, dark gray, argillaceous, massive. Upper	
+2	6 inches dense crystalline limestone	11.3 8.1
	Unexposed	32.8
+1	Calcilutite, dark gray, argillaceous, silt weathers in splotches. Bryozoa zones present. Outcrops poor	21.5
0	Calcilutite, light gray, argillaceous; weathers buff and breaks into thin shards. Thin layer green chert at top Calcilutite, light gray, argillaceous with thin to massive beds Green chert with bentonitic clay overlying it	10.8
	MEASURED THICKNESS	222.05
Or	2—TELEPHONE LINE ne and one-half miles southeast of McLemore Cove Ros secondary road, Kensington Quadrangle	ad along
ZONE	DESCRIPTION	THICKNESS
	Limestone, coarsely crystalline, dark gray, highly fossiliferous	28.3
+5	Calcilutite, argillaceous, thinly laminated, alternating light buff and dark gray layers giving a banded appearance	25.5
	Calcilutite, dark gray, argillaceous. Fossils abundant	1.2
+4	Calcilutite, argillaceous thinly laminated, alternating light buff and yellow layers	2.2

MEASURED THICKNESS ____

57.2

3—PIGEON MOUNTAIN

East from Chickamauga Creek along Scenic Highway to west flank of Pigeon Mountain, Kensington Quadrangle

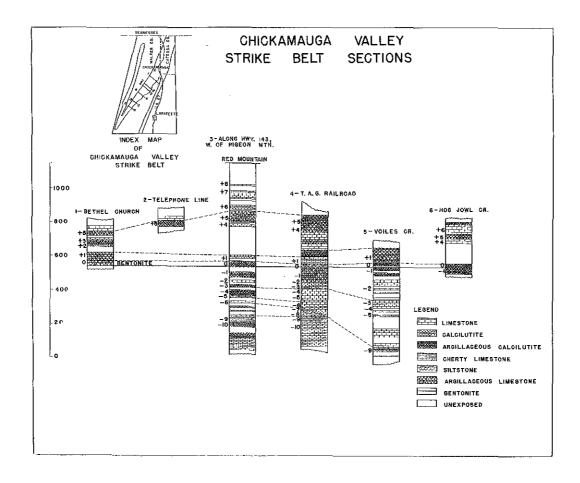
ZONE	DESCRIPTION	THICKNESS
+8	Unexposed	125.0 4.0
	Unexposed	30.0
+7	Siltstone, limy, reddish to blue, mottled; unfossiliferou Unexposed	1s. 5.0 3.0
	Limestone, blue, silty; highly fossiliferous Calcilutite, thinly bedded, weathers to buff-colored cobbles Unexposed	7.2
+6 & +5	Calcilutite, blue, silty, thinly bedded; occasional thin shale zone; fossiliferous. Unexposed Limestone, blue, coarsely crystalline, sparingly fossiliferous, interbedded with dark gray fossiliferous	10.7
	layers	
+4	UnexposedCalcilutite, very dark gray, bryozoa abundantUnexposed	13.6
+3	Calcilutite, alternately gray and yellow, thinly laminated	2.0
$+2 & \\ +1$	Calcilutite, dark gray, fossils abundant	5.5 21.0
	Chert, greenish brown	
0	Calcilutite, reddish to yellow, silty; weathers to thin, buff, unfossiliferous shards	
	Calcilutite, blue gray, massively bedded with scattered green argillaceous blebs	3.0
—1	UnexposedCalcilutite, dark gray, flaggy, silty partings	25.4 23.8
	Calcilutite, dark gray, argillaceous partings. Fossil horizon Unexposed	
—2	Limestone, dark gray, crystalline with "fossil hash" Limestone, dark gray, crystalline. Fossil horizon Unexposed	2.0
3	Limestone, dark gray, argillaceous crystalline; much fossil debris, poor exposures	16.8
	Unexposed	13.3
	Calcilutite, dark gray, argillaceous; few fossils	18.2
—4	Calcilutite, dark gray, argillaceous; no fossils, poor exposures	12.2
5	Limestone, gray, crystalline, massively bedded	14.8

	·	
	Unexposed	12.2
6	Limestone, dark gray, flaggy, lutitic. Bryozoa and brachiopods abundant Unexposed	$15.3 \\ 18.2$
	Calcilutite, yellowish gray; weathers to shards, fos- siliferous	7.0
<u></u> 7	Unexposed Calcilutite, light gray Unexposed	$15.4 \\ 1.0 \\ 21.0$
8	Limestone, light gray, coarsely crystalline; fossil	7.0
_	Limestone, light gray, crystalline with scattered	
9	brown chert nodulesLimestone, dark gray, crystalline with brown ropy chert	17.1 18.9
	Calcilutite, dark gray with scattered argillaceous bands and mud cracks	29.4 33.6
10	Calcilutite, black, argillaceous with calcite "eyes"; scattered mud cracks	29.4 68.9
	MEASURED THICKNESS	1047.6
A ZONE	4—T. A. G. RAILROAD long Tennessee, Alabama and Georgia Railroad, one-half north of Davis Crossroad, Kensington Quadrangle DESCRIPTION THE	mile ICKNESS
20112	Calcilutite, blue, alternating with red argillaceous limestone	53.0
$^{+6}_{+5}$	Limestone, massively bedded, highly argillaceous; fossiliferous	149.0
1-0	Calcilutite, thinly bedded, highly argillaceous, blue and yellow laminae	38.0
+4	Calcilutite, dark gray; highly fossiliferous	8.0
+3	Calcilutite, thinly bedded, highly argillaceous, alternating blue and yellow laminae	12.0
$^{+2\&}_{+1}$	Calcilutite, dark gray, massively bedded; fossili- ferous	23.0
0	Calcilutite, reddish-gray, argillaceous, thinly bedded Bentonite	10.0 3.0
1	Limestone, gray, massively bedded, interbedded with thin argillaceous strata Limestone, gray, coarsely crystalline, flaggy bed-	26.0
	ding, fossiliferousCalcilutite, gray to black, massively bedded, scatter-	65.0
2	ed chert nodules Calcilutite, gray, flaggy bedding; fossiliferous	$\begin{array}{c} 16.0 \\ 16.0 \end{array}$
3	Limestone, gray, crystalline; fossiliferous	27.0
5 6	, Limestone, gray, massively bedded, coarsely crystalline; some layers fossiliferous	61.0

49.0

—7	Calcilutite, dark gray, massively bedded	15.0
8	Siltstone, massively bedded, yellow and reddish-gray	36.0
9	Calcilutite, dark gray, argillaceous; black ropy chert nodules	37.0
-1 0	Calcilutite, dark gray, argillaceous partings	144.0
	MEASURED THICKNESS	739.0
A	5—VOILES CREEK long Voiles Creek one-half mile northeast of Hermon Chu Cedar Grove Quadrangle	ırch,
ZONE		ICKNESS
	Calcilutite, dark gray, argillaceous; fossiliferous	42.5
+1	Calcilutite, dark gray, very argillaceous Unexposed	$\frac{36.2}{6.9}$
	Calcilutite, dark gray, granular and argillaceous	17.2
0	UnexposedBentonite with green chert at base	$\frac{2.5}{1.5}$
	Calcilutite, dark gray, argillaceous, some crystalline and irregular cobbly beds. Fossils present	15.2 12.3
—1	Calcilutite, dark gray with argillaceous partings Unexposed Calcilutite, dark gray, argillaceous, thinly bedded; argillaceous material as yellow to greenish blebs	4.2 4.6 4.0
	Unexposed Limestone, dark gray, coarsely crystalline, argillaceous; thinly bedded	31.6 17.0 6.4
—2	Unexposed Limestone, dark gray, granular; weathers to buff color Unexposed Limestone, medium gray, crystalline, thinly bedded; fossiliferous Unexposed	13.6 1.5 34.0 2.0 13.0
3	Calcilutite, very dark gray, thinly and irregularly bedded	29.3
	Limestone, gray, coarsely crystalline, thin and regular beds	9.2
4	Unexposed Limestone, gray, dense, thinly bedded Unexposed	$12.0 \\ 5.5 \\ 18.4$
5	Calcilutite, black, massive	10.5
	Unexposed	76.5
7	Limestone, dark gray, lutitic, flaggy; fossiliferous	(0.0

	Unexposed	37.4
—8	Limestone, dark gray, coarsely crystalline, thinly bedded; very fossiliferous	24.0 0.5 0.5
.—9	Limestone, dark gray, granular; scattered calcite eyes. Black ropy chert nodules	11.5
	Calcilutite, dark gray, dense, thinly bedded. Few fossils. Mud cracks abundant	9.6
10	Unexposed Calcilutite, dark gray, dense, massive	23.7 3.1
	MEASURED THICKNESS	613.2
A	6—HOG JOWL CREEK Along Hog Jowl Creek, one-half mile southwest of Mc Cove Road, Cedar Grove Quadrangle	Lemore
	erio rocati, construction d'americandre	
ZONE		THICKNESS
ZONE +6		6.0
	DESCRIPTION Calcilutite, buff, argillaceous, poorly exposed	6.0 45.0
+6	DESCRIPTION Calcilutite, buff, argillaceous, poorly exposed Limestone, dark gray, crystalline; fossiliferous Calcilutite, dark gray, argillaceous, thinly laminated; alternately banded with siltstone. Dark gray	6.0 45.0
+6	DESCRIPTION Calcilutite, buff, argillaceous, poorly exposed Limestone, dark gray, crystalline; fossiliferous Calcilutite, dark gray, argillaceous, thinly laminated; alternately banded with siltstone. Dark gray crystalline limestone at base	48.6 45.0 48.6
+6	DESCRIPTION Calcilutite, buff, argillaceous, poorly exposed Limestone, dark gray, crystalline; fossiliferous Calcilutite, dark gray, argillaceous, thinly laminated; alternately banded with siltstone. Dark gray crystalline limestone at base Limestone, dark gray, finely crystalline; fossiliferous	48.6 47.0 17.0 144.0
+6 +5 +4	DESCRIPTION Calcilutite, buff, argillaceous, poorly exposed Limestone, dark gray, crystalline; fossiliferous Calcilutite, dark gray, argillaceous, thinly laminated; alternately banded with siltstone. Dark gray crystalline limestone at base Limestone, dark gray, finely crystalline; fossiliferous Unexposed Bentonite with green chert at base; green chert at top. Poorly exposed outcrops of light to dark gray	48.6 47.0 17.0 144.0



CHATTANOOGA VALLEY STRIKE BELT SECTIONS

1-MILL BRANCH

Along Mill Branch west of Chattanooga Valley Road, Kensington Quadrangle

ZONE	DESCRIPTION	THICKNESS
	Limestone, greenish cast, crystalline texture	20.0
+5	Unexposed	42.0
	more apparent on weathered surfaces	
+4	Calcilutite, dark gray, dense, massive	49.5
+3	Calcilutite, dark gray, slightly crystalline Calcilutite, dark gray, argillaceous and fossiliférous	3.7 10.5
+2	Calcilutite, black, argillaceous	32.0
+1	Calcilutite, dark gray, highly argillaceous; shows cobbly weathering	51.0
_	Calcilutite, medium dark gray, argillaceous; abundant mud cracks present in some layers	3.0
0	Unexposed Bentonitic clay Chert, green, weathers brown; brachiopod impres-	
	sions on upper surface	0.5
	Calcilutite, dark gray, dense with green argillaceous partings. Few scattered chert nodules near top	7.5 50.0
	Unexposed Limestone, dark gray, crystalline, thinly bedded.	30.0
—2	Fossils abundant Calcilutite, dark gray, highly argillaceous Calcilutite, dark gray, crystalline. Fossil horizon	43.5
—3	Limestone, lutitic, dark gray, crystalline	13.0
4	Limestone, dark gray, crystalline alternating with gray calcilutites	49.0
	Limestone, dark gray, coarsely crystalline, massive	3.7
5	Calcilutite, dark brown with large calcite "eyes"	11.2
-	Poorly exposed section	
—6		
7	Calcilutite, light gray, argillaceous; highly weathered "fossil hash" near top with some secondary chert. Weathers to a resistant yellow siltstone	31.0 6.8
	MEASURED THICKNESS	358.7

2-COOPER HEIGHTS QUARRY

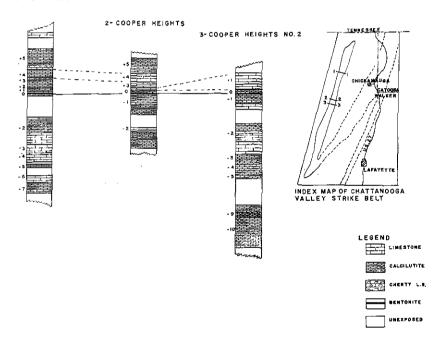
One and one-half miles north of Cooper Heights and 1000 feet west of Georgia Highway 193, Durham Quadrangle

ZONE	DESCRIPTION	THICKNESS
+5	Calcilutite, dark gray, thinly laminated argillaceous	26.6
	Calcilutite, dark gray; crystalline limestone beds about 4 inches thick. Fossil horizon	5.7
+4	Calcilutite, dark gray with thin shale seams; scattered bryozoan horizons	12.0
+3, +2	Calcilutite, dark gray, thinly laminated, argillaceous	22.6
	Limestone, medium gray, finely crystalline, massively bedded	10.0
+1	Unexposed Calcilutite, light gray, dense	7.0 1.5
0	Bentonite, yellowish with green chert showing brachiopod impressions at base	4.7
—1	Calcilutite, dark gray, argillaceous with an occasional crystalline layer with fossil debris	52.6
	Calcilutite, light gray, dense, massive beds, slightly argillaceous Calcilutite, dark gray, dense, massively bedded Poorly exposed	10.2 11.7 48.0
2	Limestone, dark gray, coarsely crystalline. Fossil horizon Unexposed Calcilutite, black, dense, poorly exposed Calcilutite, black, dense, argillaceous with some secondary chert	6.4 30.4
<u>-</u>	MEASURED THICKNESS	332.5
ZONE	3—COOPER HEIGHTS NO. 2 One-fourth mile north of Cooper Heights, east-west Georgia Highway 193, Durham Quadrangle DESCRIPTION	across THICKNESS
- •	Limestone, dark gray, finely crystalline; minute	
+1	fossil fragmentsLimestone, dark gray; fossiliferous	
0	Calcilutite, light gray to greenish-gray, argillaceous, scattered mud cracks. Some dense layers with calcite "eyes". Reddish mottling variable along strike.	
	Upper green chert layer 3 inches thick at top. Lower green chert at base. Bentonite normally associated with chert not exposed	11.0
	Calcilutite, light gray with scattered green argillaceous segregations. Abundant crinoidal remains, scattered brachiopod fragments	36.8

	MEASURED THICKNESS	652.9
10	Calcilutite, medium dark brown, massive, some crystalline layers; some argillaceous banding with scattered mud cracks	59.0
	Calcilutite, dark gray, massive, with occasional fossil layer	53.0
• • • • • • • • • • • • • • • • • • • •	Calcilutite, black, massive with brown ropy chert nodules	21.2
—9	Calcilutite, medium brown, massive beds. Calcite "eyes" unfossiliferous, weathers with chalky surface	26.6
6,7	,—8 Poorly exposed	102.0
5	Calcilutite, very dark gray, massive beds	10.0
4	Calcilutite, very dark gray, highly argillaceous, very thin beds. Abundant brachiopods and bryozoa	54.4
3	Calcilutite, dark gray; scattered outcrops	24.0
2	Limestone, dark gray, crystalline; very fossiliferous with hematite stains around fossils	39.3 50.5
	Unexposed Calcilutite, dark gray, argillaceous, thinly bedded; scattered fossils; intraformational conglomerate at base	55.0 28.7
	exposures	8.0
—1	Limestone, dark gray, argillaceous, interbedded with yellowish and reddish mottled calcilutite Limestone, dark gray, finely crystalline, scattered	11.0

CHATTANOOGA VALLEY STRIKE BELT SECTIONS

I- MILL BRANCH



LOOKOUT VALLEY STRIKE BELT SECTIONS

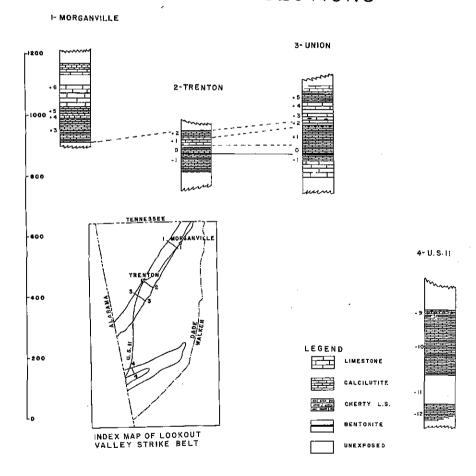
1-MORGANVILLE

On secondary road south of Morganville across Slygo Ridge, west of U. S. Highway 11, Hooker Quadrangle

ZONE	DESCRIPTION T	HICKNESS
	Calcilutite, dark gray, argillaceous, mottled green, thinly beddedLimestone, dark gray, coarsely crystalline, massive-	19.0
	ly bedded	. 18.5
+6	Unexposed	. 34.5
	Limestone, dark to light gray, finely crystalline, massively bedded, argillaceous; some fossiliferous layer Limestone, dark gray, coarsely crystalline; fossiliferous	s 24.5
	Calcilutite, dark gray, thinly bedded, silty with greenish cast	20.6
+5	Calcilutite, dark gray, massively bedded; mottled and silty Calcilutite, dark gray, thinly laminated	6.4 7.0
-	Calcilutite, black, massively bedded	
		
_	Calcilutite, dark gray, thinly laminated, silty	
+3	Calcilutite, dark gray, massively bedded Calcilutite, light gray, thinly laminated	. 10.5 . 40.0
-	MEASURED THICKNESS	
		. 200.2
	2—TRENTON West of U. S. Highway 11 in Trenton City limits, north	of
	Georgia Highway 2, Trenton Quadrangle	
ZONE	Georgia Highway 2, Trenton Quadrangle $DESCRIPTION$	HICKNESS
$ZONE \\ +2$	Georgia Highway 2, Trenton Quadrangle	HICKNESS
	Georgia Highway 2, Trenton Quadrangle $DESCRIPTION$	HICKNESS
+2	Georgia Highway 2, Trenton Quadrangle DESCRIPTION To Calcilutite, dark gray, massively bedded, finely laminated; weathers buff	HICKNESS 21.2 32.5
+2	Georgia Highway 2, Trenton Quadrangle DESCRIPTION Calcilutite, dark gray, massively bedded, finely laminated; weathers buff Calcilutite, dark gray, massively bedded Unexposed Calcilutite, dark gray to buff, argillaceous; green	21.2 32.5 13.8
+2	Georgia Highway 2, Trenton Quadrangle DESCRIPTION To Calcilutite, dark gray, massively bedded, finely laminated; weathers buff Calcilutite, dark gray, massively bedded Unexposed	#ICKNESS 21.2 32.5 13.8 3.8 10.5
+2	Georgia Highway 2, Trenton Quadrangle DESCRIPTION Calcilutite, dark gray, massively bedded, finely laminated; weathers buff Calcilutite, dark gray, massively bedded Unexposed Calcilutite, dark gray to buff, argillaceous; green chert at base Calcilutite, dark gray, argillaceous, weathers to buff-colored shards	21.2 21.2 32.5 13.8 3.8 10.5 4.1
+2 +1 0	Georgia Highway 2, Trenton Quadrangle DESCRIPTION T. Calcilutite, dark gray, massively bedded, finely laminated; weathers buff Calcilutite, dark gray, massively bedded Unexposed Calcilutite, dark gray to buff, argillaceous; green chert at base Calcilutite, dark gray, argillaceous, weathers to buff-colored shards Bentonite with green chert at base Calcilutite, dark gray, argillaceous with scattered crystalline layers. Few scattered chert nodules	17.0 39.0
+2 +1 0 -1	Georgia Highway 2, Trenton Quadrangle DESCRIPTION Calcilutite, dark gray, massively bedded, finely laminated; weathers buff Calcilutite, dark gray, massively bedded Unexposed Calcilutite, dark gray to buff, argillaceous; green chert at base Calcilutite, dark gray, argillaceous, weathers to buff-colored shards Bentonite with green chert at base Calcilutite, dark gray, argillaceous with scattered crystalline layers. Few scattered chert nodules Calcilutite, dark gray with thin crystalline layers	32.5 32.5 13.8 3.8 10.5 4.1 17.0 39.0 141.9
+2 +1 0 -1	Georgia Highway 2, Trenton Quadrangle DESCRIPTION Calcilutite, dark gray, massively bedded, finely laminated; weathers buff Calcilutite, dark gray, massively bedded Unexposed Calcilutite, dark gray to buff, argillaceous; green chert at base Calcilutite, dark gray, argillaceous, weathers to buff-colored shards Bentonite with green chert at base Calcilutite, dark gray, argillaceous with scattered crystalline layers. Few scattered chert nodules Calcilutite, dark gray with thin crystalline layers MEASURED THICKNESS 3—UNION Cast of U. S. Highway 11, three-fourths mile north of Union Trenton Quadrangle	#ICKNESS 21.2 32.5 13.8 3.8 10.5 4.1 17.0 39.0 141.9 Thion,

+4	Limestone, medium to dark gray, coarsely crystal- line, massively bedded; scattered exposures	23.0	
	Unexposed	11.8	
+3	Limestone, dark gray, coarsely crystalline, black chert nodules present; very fossiliferous	22.2	
+2	Limestone, dark gray, thinly bedded; some coarsely crystalline layers	18.5	
+1	Calcilutite, light gray, thinly bedded	61.0	
0	Calcilutite, light gray; chert at top Bentonite, underlain by 1 inch green chert and 1 foot finely crystalline limestone	30.5 3.1	
	Calcilutite, dark gray with some crystalline limestone	18.2	
—1	Limestone, medium gray, yellow argillaceous segregations Limestone, dark gray, finely crystalline, thinly	10.4	
	bedded; scattered fossiliferous layers	40.0	
	MEASURED THICKNESS	274.7	
4-U. S. HIGHWAY 11 Along Tadpole Branch across U. S. Highway 11, Trenton Quadrangle			
ZONE	DESCRIPTION TH	ICKNESS	
—9	Calcilutite, black with black ropy chert nodules	9.7	
	Calcilutite, dark gray, some silty layers; occasional		
—10	fossiliferous zoneCalcilutite, dark brown, thinly laminated; poorly	146.0	
	exposed	56.0	
11	Unexposed	$\begin{array}{c} 94.0 \\ 16.0 \end{array}$	
—12	Calcilutite, buff, base unexposed		
	MEASURED THICKNESS	321.7	

LOOKOUT VALLEY STRIKE BELT SECTIONS



GENERAL DESCRIPTION OF OFFSHORE ZONES

Zone +8

Thickness:

55 to 75 feet in Rabbit Valley; 47 feet in Chickamauga Valley; 30 feet in Chattanooga Valley; and 35 to 43 feet in Lookout Valley.

Description:

This zone can only be measured in two localities in Rabbit Valley and these measurements indicate a distinct thinning from north to south. The lower few feet are composed of light brown silty limestone with an abundance of fossils. Above the fossiliferous layers the zone is poorly exposed. Where present, the exposures are composed of thinly bedded, shaly limestones grading upward into greenish-blue, coarsely crystalline limestones in 1 to 2 inch layers separated by green shale partings.

In Chickamauga Valley the rocks appear as blue, finely crystalline limestones on the surface. However, silt makes up 65 to 75 percent of their composition and clay is almost completely absent. In this belt the rocks are completely devoid of fossils. The thin, red-colored limy rocks are mostly laminated and often show cross lamination.

The zone presents much the same picture in Chattanooga Valley. It is thinner than in Chickamauga Valley, unfossiliferous and badly weathered. In the unweathered condition the rocks appear as rather pure limestones, but insolubles are almost always higher than 50 percent.

In Lookout Valley, two distinct lithologic types make up the zone. The lower 15 to 20 feet consist of light blue to light green, fine- to medium-grained crystalline, silty lime-stones with fossils locally abundant. This is overlain by 15 to 20 feet of light blue, calcareous, laminated siltstones. Normally the laminae are parallel, but layers of strongly crossbedded laminae are often present. Beds range from a few inches to 2 feet in thickness. Shale partings are not present between beds but green siltstone pebbles are often noted in the siltstones and limestones.

Fossils Present in Rabbit Valley:

Bryozoa:

Petogophora sp.

Prasopora hospitalis Nicholson

Brachiopods:

Hebertella frankfortenis Foerste H. sinuata (Hall) Leptaena sp. Platystrophia acutilirata (Conrad) Plectorthis fissicosta Hall

Fossils Present in Lookout Valley:

Brachiopod:

Platystrophia ponderosa Foerste

Location of Outcrops:

- 1) In bed of stream flowing through Parker Gap, Ringgold Quadrangle.
- 2) In ravines on scarp slope of Taylor Ridge near Ringgold Water Gap, Ringgold Quadrangle.
- 3) Along roadcut on south side of Georgia Highway 143 on Pigeon Mountain, Kensington Quadrangle.
- 4) Along old Central of Georgia roadbed near McCallie Lake in the Fort Oglethorpe Quadrangle.
- 5) In Tadpole Branch, 800 feet east of U. S. Highway 11, Trenton Quadrangle.
- 6) In Crawfish Creek, 300 feet east of U. S. Highway 11, Trenton Quadrangle.

Zone +7

Thickness:

90 feet in Rabbit Valley; 26 feet in Chickamauga Valley; 38 feet in Chattanooga Valley; and 24 feet in Lookout Valley.

Description:

The dominant feature of this zone is the presence of red beds. In the eastern belts the lithology is uniform throughout and is composed of massive, fine-grained limestone that, with the exception of a few blue-gray layers, is predominantly reddish-brown or purple in color. A large amount of silt is intermixed with the limestone and on dry weathered surfaces the rock appears to be a red, fine-grained sandstone. Fossils are absent in all exposures.

The total thickness of the zone as well as the thickness of the individual beds is much reduced in Chickamauga Valley. The red mudstone layers alternate with beds of limy siltstone none of which exceeds 8 inches in thickness. In some instances the individual layers are only $\frac{1}{8}$ inch thick.

The lower 1 foot in Chattanooga Valley consists of a thinly laminated, bluish-gray, limy siltstone. Above this horizon the zone is composed of alternating bands of red and yellow mudstone or limestone. The red bands normally are less than 1 inch in thickness, and rarely may be up to 6 inches thick. This zone is seldom exposed in this strike belt, however, when present, it can be easily recognized by its red and yellow color, the banding, and the complete absence of fossil remains.

In Lookout Valley, the zone lies in sharp contact with the massive argillaceous limestone of Zone +6. The lower 5 or 6 feet consists of mottled purple and yellow siltstone which contains some clay, fossil fragments, and small pieces of limestone from the top of Zone +6. Overlying this, the remainder consists of alternating bands of purple clay and yellow silt.

Location of Outcrops:

- 1) In bed of stream flowing through Parker Gap, 2400 feet southeast of Parker Gap Church, Ringgold Quadrangle.
- 2) In the northern end of Taylor Ridge on the south side of the Ringgold Water Gap, Ringgold Quadrangle.
- 3) On south side of Georgia Highway 143, west side of Pigeon Mountain, Kensington Quadrangle.
- 4) Along old Central of Georgia Railroad near McCallie Lake, Fort Ogethorpe Quadrangle.

- 5) Along Lookout Mountain Scenic Highway three-fourths mile west of Cooper Heights, Durham Quadrangle.
- 6) In roadcut on U. S. Highway 11 at Wildwood, Hooker Quadrangle.
- 7) Along west side of Taylor Ridge at Maddox Gap, Catlett Quadrangle.

Zone +6

Thickness:

Only the upper 55 feet is exposed in Rabbit Valley; 150 feet thick in Chickamauga Valley; 136 feet in Chattanooga Valley; and 137 to 157 feet in Lookout Valley.

Description:

The lithology of the zone is uniform throughout its extent but the characteristic fauna make this a very distinctive unit. Throughout its thickness the rocks consist of blue, flaggy, crystalline limestone separated by shale partings which are more obvious on weathered outcrops. The zone is best exposed in the Chickamauga and the Lookout Strike Belts where it can be divided into sub-units. In Rabbit Valley and Chattanooga Valley it is so poorly and incompletely exposed, that only its fauna and general characteristics can be studied.

In Chickamauga Valley, the zone may be divided into a lower unfossiliferous zone 26 feet thick and the upper fossiliferous zone of 124 feet thickness. In Lookout Valley, light green, argillaceous limestone occurs in the upper part of the horizon.

Much of the rock fabric is a reflection of the large quantity of fine fossil debris and well-preserved forms.

Fossils:

Coral:

Tetradium fibratum Safford

Bryozoa:

Amplexipora columbiana Ulrich & Bassler Atactoporella sp.

Callopora andrewsi Nicholson

C. dalei (Edwards and Haime)

C. ramosa D'Orbigny

C. ramosa var. rugosa

C. sigillaroides Nicholson

C. subnodosa Ulrich

Constellaria sp.

C. prominens Ulrich

Dekauella ulrichi Nicholson

Dekayia aspera Edwards & Haime

Eridotrypa sp.

E. mutabilis Ulrich

Escharopora falciformis (Nicholson)

Hallopora dalei (Edwards & Haime)

Heterotrypa frondosa?

H. parvulipora Ulrich & Bassler

Homotrypa sp.

H. cincinnationsis Bassler

H. curvata Ulrich

H. culindrica Bassler

H. flabellaris Bassler

H. grandis Bassler

H. obligua Ulrich

Leptotrupa clavis Ulrich

Monotrypa intabulata Winchell & Ulrich

Petigophora sp.

Prasopora sp.

Brachiopods:

Hebertella borealis Hall & Clarke ?

H. frankfortensis Foerste

H. occidentalis Hall

H. sinuata (Hall)

Orthorhyncula linneyi (James)

Platystrophia crassa James

P. colbiensis ?

P. colbiensis mutata ?

P. elegantula ?

P. juvensis?

P. laticosta (Meek)

P. ponderosa Foerste

P. precursor Foerste

P. strigosa ?

P. sublaticosa (Meek)

Plectorthis fissicosta Hall

P. plicatella (Hall)

Rafinesquina alternata (Emmons)

Rhynchotrema capax (Conrad)

Zygospira sp.

- Z. modesta Say
- Z. recurvirostris (Hall)

Pelecypods:

Byssonchia sp.
B. intermedia (Meek & Worthen)

Gastropods:

Hormotoma sp.
Liospira sp.
Lophospira bowdeni ?

Cephalopods:

Augustoceras sp.
Cyrtoceras sp.
C. vallandinghami ?
Michelinoceras sp.
Valcouroceras sp.

Trilobite:

Flexicalymene sp.

Location of Outcrops:

- 1) Along telephone line, 1000 feet north of Georgia Highway 143, Kensington Quadrangle.
- 2) Along south side of Georgia Highway 143, west of Pigeon Mountain, Kensington Quadrangle.
- 3) 300 feet east of Georgia Highway 193 at Haysville, Fort Oglethorpe Quadrangle.
- 4) Along Powder Mill Branch east of McCallie Lake in the Fort Oglethorpe Quadrangle.
 - 5) In quarry east of Morganville, Hooker Quadrangle.
- 6) Roadcuts of U. S. Highway 11 between Wildwood and Morganville, Hooker Quadrangle.

Zone +5

Thickness:

Zone is unexposed in Rabbit Valley; 52 feet in Chicka-

mauga Valley; 61 to 73 feet in Chattanooga Valley; and 42 to 75 feet thick in Lookout Valley.

Description:

The lithologic features of this zone are normally persistent throughout the entire area and show only minor variations. It does not differ appreciably from the lower laminated rocks of Zone +3. The bedding is more massive and tends to break along the numerous clay laminae. The clay content is higher and consequently there are more yellow layers than blue. Like Zone +3, the blue layers are silty limestones and the yellow layers are argillaceous limestones. Near the middle of the zone in Lookout Valley a light blue to light green. banded limestone occurs. In most areas the upper contact is unexposed but where it is seen the zone grades into Zone +6 by a decrease in the thickness of the silty layers and a corresponding increase in the blue limestone layers. Fossils become more plentiful near the top of the zone with the decrease in silt. The fauna is represented by fragments of brachiopods and an occasional unidentifiable bryozoan.

Locations of Outcrops:

- 1) Along telephone line, 1000 feet north of Georgia Highway 143, Kensington Quadrangle.
- 2) Along Georgia Highway 143, west of Pigeon Mountain, Kensington Quadrangle.
- 3) On Tennessee, Alabama, and Georgia Railroad, 1500 feet east of McLemore Cove Road, Kensington Quadrangle.
- 4) 600 feet west of Georgia Highway 193 at Haysville in the Fort Oglethorpe Quadrangle.
- 5) Along Powder Mill Branch one-half mile east of Mc-Callie Lake in the Fort Oglethorpe Quadrangle.
- 6) Along secondary road 1500 feet west of U. S. Highway 11 at Morganville, Hooker Quadrangle.

Zone +4

Thickness:

Unexposed in Rabbit Valley; 7 feet thick in Chickamauga

Valley; 9 feet in Chattanooga Valley; 9 feet in Lookout Valley.

Description:

This zone, because of the abundant fossils present and its distinctive lithology, is separated from the underlying and overlying laminated limestones. In Chickamauga Belt exposures of the rocks are black; lutitic to finely crystalline limestone. On the weathered surfaces the beds are massive and blue in color. Fossils are rare in sections but appear abundantly on weathered surfaces because the rock is crumbly and disintegrates more rapidly than the fossils.

The zone is slightly thicker in the Chattanooga Valley Belt but the fauna is less abundant and poorly preserved. Typically the rocks consist of blue-gray, finely crystalline to lutitic limestone with irregular argillaceous bands.

The zone has remarkable persistence in lithology, thickness, and faunal content throughout the area and appears much the same in Lookout Valley as it does in the strike belts to the east. Since the rocks above and below weather so rapidly, this zone appears as thick slabs which lie scattered at random on the surface.

The upper and lower contacts are not well-defined and the zone grades upward and downward into the laminated rocks of Zone +5 and Zone +3 respectively.

Fossils:

Bryozoa:

Batostoma magnapora?
Callopora dumalis Ulrich
C. goodhuensis Ulrich
Constellaria sp.
Dekayella sp.
Eridotrypa sp.
Homotrypa curvata var. praecipta Bassler
Rhinidictya sp.

Brachiopods:

Hebertella sp.
H. borealis (Billings)
H. frankfortensis Foerste
H. occidentalis Hall

Rhynchotrema increbescens (Hall) Zygospira recurvirostris (Hall)

Gastropods:

Liospira sp.
Lophospira sp.

Cephalopod:

Orthoceras sp.

Location of Outcrops:

- 1) In bank of stream along telephone line, 1000 feet north of Georgia Highway 143, Kensington Quadrangle.
- 2) Along Tennessee, Alabama, and Georgia Railroad, 1500 feet east of McLemore Cove Road, Kensington Quadrangle.
- 3) 600 feet west of Georgia Highway 193 at Haysville in the Fort Oglethorpe Quadrangle.
- 4) Along Powder Mill Branch one-half mile east of Mc-Callie Lake in the Fort Oglethorpe Quadrangle.
- 5) Along Mill Creek, just west of Georgia Highway 193, northwest Kensington Quadrangle.
- 6) Along secondary road, 1000 feet west of U. S. Highway 11 at Morganville, Hooker Quadrangle.
- 7) Along Southern Railroad seven-tenths mile south of Georgia Highway 2 overpass, Trenton Quadrangle.

Zone +3

Thickness:

Unexposed in Rabbit Valley; 40 feet thick in Chickamauga Valley; 33 feet thick in Chattanooga Valley; 119 feet thick in Lookout Valley.

Description:

Throughout the entire thickness of this zone in Chickamauga Valley and Chattanooga Valley, the rocks are thinly laminated except for an occasional thicker band of finegrained limestone or dark-gray calcilutite. The greater part

of the unit consists of alternations of thin, yellow argillaceous laminae and bluish-gray calcareous laminae less than 1 mm. in thickness. The argillaceous laminae average 0.37 mm. and the calcareous laminae average 0.52 mm. Normally the argillaceous lamina initiates each couplet and grades upward into the calcareous lamina, which is separated from the next overlying layer by a sharp, well-defined boundary.

Generally the laminations are persistent laterally with little variation in thickness, however, occasionally they are interrupted by intraformational conglomerates and breccias.

In Lookout Valley, the lithology of the zone is different in part and quite variable in thickness. The thickness of the lower unit varies from 14 feet in the north, to 25 feet in the middle and to 5 feet in the extreme southern part of the strike belt.

This lower member consists of bands of dark blue, fine-grained, silty limestones, ½ inch to 1 foot in thickness, separated by yellow, argillaceous laminae a few millimeters in thickness.

Unit 2 of Zone +3 in this strike belt shows a decrease in thickness from 62 feet in the north to 38 feet in the southern part. In contrast to the thinning in the south is the rapid thickening to the west. The thickness is 88 feet in the westernmost exposure. The lithology is constant throughout and consists of alternating beds of black calcilutite and fine to coarsely crystalline limestone. The beds range from 1 inch to 1 foot in thickness and lie in sharp contact with one another. Although the lithology is constant the faunal elements are highly variable. This unit has no correlations in the eastern strike belts and seems to represent a local change in depositional environment.

Unit 3 is essentially a repetition of Unit 1. Laminae begin to appear immediately above the contact and continue upward to the middle of the zone. On weathering the argillaceous laminae are yellow and contrast sharply with the blue, finegrained limestone layers. These laminae are more numerous and continuous than those in Unit 1. Mud cracks and ripple marks occur frequently.

Near the middle of the zone a 7 foot unit of lutitic and fine-

grained limestone is present. The distinctive feature is the black chert nodules which rarely exceed 3 inches in diameter. Above the middle unit laminated limestones appear. Silt and fine-grained sand increase upward, and as a result the rocks of the upper part weather easily and are poorly exposed. The rocks of this unit are gray to light brown, and often contain green clay pebbles. Laminae are crossbedded, crumbled, and broken.

Fossils:

Sponges:

Stromatocerium pustulosum Safford

Corals:

Tetradium cellulosum (Hall)
T. fibratum Safford

Brachiopods:

Hebertella frankfortensis Foerste H. occidentalis Hall Platystrophia trentonensis McEwan

Gastropod:

Hormotoma sp.

Pelecypod:

Byssonchia cf. B. intermedia (Meek & Worthen)

Ostracods:

Isochilina nelsoni Jones ?
Leperditia fabulites (Conrad)

Location of Outcrops:

- 1) One mile east of Old Bethel Church, Kensington Quadrangle.
- 2) South side of Georgia Highway 143, one mile west of Pigeon Mountain, Kensington Quadrangle.
- 3) In quarry, one and one-half miles north of Cooper Heights in the Durham Quadrangle.

Zone +2

Thickness:

In Rabbit Valley about 30 feet since the top is unexposed and complete thickness cannot be determined; 20 feet in Chickamauga Valley; 39 feet in Chattanooga Valley; and 20 to 40 feet in Lookout Valley.

Description:

Tetradium fibratum is a principal constituent of the rock in all areas of outcrops and therefore the zone is easily recognizable and useful as a marker horizon in correlation.

In Rabbit Valley, the easternmost belt of exposure, the lower few feet of the unit are composed of massive 1 to 2 foot layers of bluish-gray, coarsely crystalline limestone. The remainder of the zone exposed is made up of dark, fine-grained limestone and dark gray calcilutite. The fine-grained horizons contain many large colonies of **Tetradium fibratum**. On many outcrops the coral colonies are 1 to 2 feet in diameter and cover most of the outcrop surface.

In Chickamauge Valley, the zone is thinner and the limestone is massive, dark gray, and finely crystalline. Tetradium is equally abundant here. The zone thickens westward to 39 feet in Lookout Valley. Here the lower few feet are gray, coarsely crystalline limestone which rests in sharp contrast on the underlying fine-grained to lutitic limestone. The crystalline layers grade upward into black calcilutite 4 feet above the contact and the remainder of the zone consists of black, fine-grained limestone. In this unit Tetradium fibratum occurs in profusion. Other fossil species also occur but are of minor importance.

In Lookout Valley, the lower limit is not as well-defined as in the strike belts to the east because **Tetradium** is also present in the underlying zone and becomes progressively more abundant until it predominates the fauna. The limestone is dark gray, finely crystalline, and massively bedded. In many instances the spaces between the colonies are filled with fragments of **Tetradium** corallites.

Overlying the coral biostrome in this strike belt are thin layers of dark brown, medium-grained sandstone which con-

tain angular quartz grains, quartz shards, and volcanic glass fragments. Its presence would indicate the previous existence of a metabentonite layer.

The top 5 feet of light brown, argillaceous limestone carries an abundance of bryozoa.

The occurrence of the **Tetradium** biostrome may represent the time equivalence of this horizon in all areas of outcrop but it certainly represents an environment in which pure limestone was being deposited. A trend from high silt content in 0 Zone to less silt in Zone +1, to still less in Zone +2 is quite pronounced.

Fossils:

Coral:

Tetradium fibratum Safford

Bryozoa:

Batostoma minnesotense Ulrich B. varum? B. winchelli Ulrich Callopora multitabulata (Ulrich) Pachydictya foliata Ulrich Rhynidictya mutabilis Ulrich

Brachiopod:

Chaetetes sp.
Rhynchotrema sp.
R. argenturbiem (White)

Gastropod:

Hormotoma sp. Lophospira sp.

Ostracods:

Isochilina sp. Leperditia sp.

Location of Outcrops:

1) 1900 to 2000 feet east of Georgia Highway 151, one and one-half miles north of Ringgold, Ringgold Quadrangle.

- 2) One mile east of Old Bethel Church, Kensington Quadrangle.
- 3) South side of Georgia Highway 143, one mile west of Pigeon Mountain, Kensington Quadrangle.
- 4) In quarry one and one-half miles north of Cooper Heights in the Durham Quadrangle.
- 5) One-fourth mile north of Cooper Heights Cemetery, Durham Quadrangle.
- 6) Along Rising Fawn-Amos Mill Road one and one-half miles south of Rising Fawn, Sulphur Springs Quadrangle.
- 7) 100 feet east of the intersection of the Sulphur Springs Gap Road and the Southern Railroad, Sulphur Springs Quadrangle.

Zone +1

Thickness:

The thickness of Zone +1 is 139 feet in Rabbit Valley; 82 feet in Chickamauga Valley; 66 feet in Chattanooga Valley; and 58 feet in Lookout Valley.

Description:

This zone can be subdivided into two units in most areas of outcrop but for the sake of convenience it is considered as one. Although **Rhynchotrema** sp. occur scattered throughout many zones, they are more abundant in this zone than any other and hence reference is made to this as the "**Rhynchotrema Zone**".

In Rabbit Valley the rock in the lower part is a gray to dark gray, fine- to medium-grained, fossiliferous limestone. The beds are thin, irregular layers 1 to 3 inches thick separated by silt layers up to ½ inch thick.

The upper 44 feet in Rabbit Valley are composed of brown, fine-grained argillaceous limestone, blue-gray, medium-grained crystalline limestone, and a light-brown siltstone. The argillaceous material is intermixed in the rock rather than occurring along the bedding planes as in the lower part.

The presence of **Rhynchotrema increbescens** in large numbers in the lower horizons of the upper unit make it easily recognizable and therefore a useful "key bed". In Chickamauga Valley, the lower unit is characterized by massively bedded, medium gray limestone and abundant **Rhychotrema increbescens**.

The overlying unit is composed of black calcilutite with intermittent shale layers.

In Chattanooga Valley the lower unit is 35 feet thick and generally composed of a rather nondescript dark gray, fine-grained limestone. Normally it is poorly exposed in this strike belt but locally **Rhynchotrema increbescens** is common.

The upper unit is composed of light gray, thick crystalline limestone layers separated by thin argillaceous layers. Fossils are abundant and well-preserved in this unit.

The lower unit is quite thin in Lookout Valley and averages about 10 feet. Outcrops are poor and widely scattered. Alternating layers of light gray and light green, lutitic and mediumgrained limestone occur.

The upper unit thins from 52 feet to 16 feet from north to south along the strike. In general the unit is composed of medium gray, fine- to medium-grained crystalline limestone. Impurities are confined mosty to argillaceous partings. Rhynchotrema increbescens occurs in large numbers in the weathered outcrops.

The percentage of silt in the zone decreases upward in all strike belts. The layer of most prolific **Rhynchotrema** occurs in the upper unit in Rabbit Valley, Chattanooga Valley, and Lookout Valley but is present in the lower unit in Chattanooga Valley. Also attention should be directed to the westward thinning the zone.

The upper boundary of the zone is less well-defined in the westernmost belt than in the other strike belts.

Fossils:

Sponges:

Stromatocerium sp.

- S. pustolosum Safford
- S. rugosum Hall

Corals:

Streptelasma sp.
Tetradium fibratum Safford

Bryozoa:

Batostoma implicatum Nicholson
B. minnesotense Ulrich
Eridotrypa sp.
Homotrypa sp.
H. subramosa Ulrich
Pachydictya foliata Ulrich
Rhinidictya sp.
R. mutabilis Ulrich

Brachiopods:

Archaeorthis (?) sp.
Fascifera subcarinata Ulrich & Cooper
Hebertella sp.
H. borealis (Billings)
Rafinesquina trentonensis Conrad
Rhynchotrema sp.
R. argenturbiem (White)
R. increbescens (Hall)
Zygospira modesta Say

Gastropods:

Hormotoma gracilis (Hall) Lophospira sp.

Cephalopod:

Orthoceras sp.

Ostracod:

Leperditia sp.

Location of Outcrops:

- 1) 1500 to 1900 feet east of Georgia Highway 151, one and one-half miles north of Ringgold, Ringgold Quadrangle.
- 2) In quarry one and one-half miles north of Cooper Heights in the Durham Quadrangle.

- 3) Near top of McFarland Quarry in Fort Oglethorpe Quadrangle.
- 4) Along Rising Fawn-Amos Mill Road one and one-half miles south of Rising Fawn, Sulphur Springs Quadrangle.
- 5) 100 feet east of the intersection of the Sulphur Springs Gap Road and the Southern Railroad, Sulphur Springs Quadrangle.

0 Zone - A Horizon

This zone is characterized by the presence of bentonite which is underlain by a conglomeratic quartzite in the easternmost outcrop belts and by a layer of green chert in the strike belts west from Taylor Ridge. Although the bentonite is frequently covered, the green chert layer makes a useful horizon because it commonly crops out or can be traced as residuum in the soil. Since the ash fall responsible for the bentonite must have been the same one in all areas, the bentonite should be time-equivalent. Therefore, it has been selected as the primary datum plane and all sections have been measured above and below this horizon.

The bentonite varies in thickness from 1.3 feet in the Mill Creek Valley Strike Belt; 2 to 4 feet in the Rabbit Valley Strike Belt; 3 to 5 feet in the Chattanooga Valley Strike Belt; 3 to 4 feet in the Lookout Valley Strike Belt.

The zone varies from a light, yellowish-brown to a compact, green, blocky clay with small biotite and quartz crystals. The quartzite beneath the bentonite in the Hamilton Mountain, Mill Creek, and Dug Gap Sections is light gray, fine-grained, and well-indurated.

The chert in the remainder of the area varies from a drab green to olive-green in color and from 4 to 10 inches in thickness. Frequently a thin red, rust-colored layer is present on the top surface in which is found a well-developed joint pattern. Invertebrate tracks and trails are found on this surface in Rabbit Valley and patches of fossil remains occur in most outcrops in Chattanooga and Lookout Valleys. In at least one outcrop ripple marks are preserved in the chert.

The contact between the top of the chert and the overlying




Figure 5. Invertebrate tracks in green chert layer in Rabbit Valley.

bentonite is sharp, but the contact between the underlying limestone and the base of the chert is irregular, with inclusions of each in the other. The presence of fossil remains, ripple marks, and the irregular lower contact indicate that the chert is secondary and in all probability, the bentonite was the source for the silica.

In west Chickamauga Valley, the dark maroon siltstone is very thin and is associated with olive-drab argillaceous limestone which contains approximately the same amount of insoluble material as the red beds. The zone is unfossiliferous but contains ripple marks, crossbedding, and mud cracks.

In Chattanooga Valley, the red beds are occasionally seen lensing into the brown and yellow argillaceous limestone. The thickness of these seldom exceeds 2 to 3 feet. In the northern part of the Valley, there are two metabentonite beds. The red beds are absent and the interval between the metabentonite layers is entirely occupied by light brown, highly argillaceous limestone.




Figure 6. Bentonite horizon in McFarland Gap Quarry, Chickamauga Valley.

In Lookout Valley, the zone contains much less silt, no red material, and consists of light gray to light green, alternating bands of lutitic and medium crystalline limestone. The bands vary from 1 to 4 inches in thickness, commonly contain mud cracks and intraformational conglomerates. In one outcrop there are five thin layers of metabentonite.

Fossils:

Bryozoa:

Escharopora sp. Pachydictya foliata Ulrich Rhinidictya mutabilis Ulrich

Brachiopods:

Hebertella sp.
Hesperorthis sp.
Rafinesquina sp.
Strophomena sp.
S. incurvata (Shepard)
Zygospira sp.
Z. recurvirostris (Hall)
Z. modesta (Say)

0 Zone - B Horizon

This is one of the most variable zones in the entire Ordovician Section both in thickness and lithology. It is 13 feet thick at Hassler's Mill; 28 to 45 feet thick in Rabbit Valley; 12 to 15 feet thick in west Chickamauga Valley; about 25 feet thick in Chattanooga Valley; and 18 to 35 feet thick in Lookout Valley.

In the Hassler's Mill Section it is composed of yellow to red, thinly bedded siltstone overlain by a thin layer of quartzite. The upper bentonite which is present in the other strike belts is absent in this area.

In the Rabbit Valley area, 12 feet of red calcareous siltstone overlies the lower metabentonite which in turn is overlain by 3 feet of limestone conglomerate, which in turn is overlain by 10 feet of red calcareous siltstone.

Bentonite layers occur at intervals of 22, 38, 55, 74, and 113 inches above the lower contact at Trenton, Georgia.

The red calcareous siltstone lithology thins westward from Rabbit Valley into west Chickamauga and Chattanooga Valley and cannot be recognized as such in Lookout Valley.

Fossils are absent except in Lookout Valley.

Fossils:

Coral:

Streptelasma profundum (Conrad)

Cephalopod:

Orthoceras sp.

0 Zone - C Horizon

This horizon is composed of a thin green chert layer overlain by metabentonite of variable thickness. It is absent in the Hamilton Mountain and Hassler's Mill Sections where its position is occupied approximately by the upper quartzite layer. In Rabbit Valley it is 1 foot thick; 6 inches thick in west Chickamauga Valley; up to 7 feet in thickness in Chattanooga Valley and approximately the same thickness in Lookout Valley. Fossils are completely absent from the surface of the chert.

Location of Outcrops:

- 1) Near Hassler's Mill on U. S. Highway 41, three-fourths mile east of Rocky Face Village, Tunnel Hill Quadrangle.
- 2) 1300 feet east of Georgia Highway 151, one and one-half miles north of Ringgold, Ringgold Quadrangle.
- 3) At McFarland Quarry, two and one-half miles west of Chickamauga National Park Headquarters on McFarland Gap Road, Fort Oglethorpe Quadrangle.
- 4) Along Mill Creek, 50 feet east of Georgia Highway 193 in the Kensington Quadrangle.
- 5) In the Quarry one and one-half miles north of Cooper Heights and one-fourth mile west of Georgia Highway 143, Durham Quadrangle.
- 6) Behind Antioch Church, one-fourth mile northwest of Cedar Grove, Cedar Grove Quadrangle.
- 7) West of Georgia Highway 193 at Haysville in the Fort Oglethorpe Quadrangle.
- 8) On Georgia Highway 143, three-fourths mile east of intersection with McLemore Cove Road, Kensington Quadrangle.
- 9) In roadbed 150 feet east of Old Bethel Church, Kensington Quadrangle.
- 10) In roadcut along Georgia Highway 2 in front of Trenton Church of God, three-tenths mile west of U. S. Highway 11, Trenton Quadrangle.
- 11) On Southern Railroad one and three-tenths miles south of Rising Fawn, Sulphur Springs Quadrangle.

Zone -1

Thickness:

Zone —1 is 67 feet thick in Rabbit Valley; 64 feet in Chickamauga Valley; 59 feet in Chattanooga Valley; and in Lookout Valley it is 65 feet thick.

Description:

In Rabbit Valley, the rocks are, for the most part, dark gray, fine- to medium-grained, crystalline limestone which show considerable amounts of argillaceous material occurring as thin, yellow-brown silt layers or as irregularly shaped blebs which stand out in low relief on weathered surfaces of the blue-gray limestone. The limestone of the lower part contains blebs of olive-green calcilutite. Grain size in the limestone decreases from bottom to top.

In Chickamauga Valley only the upper and lower parts are persistently exposed; the middle 40 feet being so variable in lithology that persistency is not possible.

The upper 10 feet are gray-blue limestone with argillaceous material occurring as blebs of green color and as thin partings. The lower 15 feet of the zone are composed of buff-colored limy mudstone and olive-green argillaceous limestone.

The middle portion is composed of argillaceous, buff-colored limestone with some beds of crystalline limestone interspersed. Limy siltstone showing thin or cross laminations is scattered through the middle part of the zone.

In Chattanooga Valley the lower 6 feet are composed of massively-bedded, blue, medium-grained crystalline limestone. Upwards the rocks become more argillaceous and the grain size of the limestone is reduced. Most of the limestone in the middle portion is thinly bedded with abundant thin argillaceous bands. Intraformational conglomerates always occur at the base of each crystalline layer. The rocks in the upper 10 or 12 feet are of massively bedded, dark-gray, and brownish-gray calcilutite.

In Lookout Valley Zone —1 is separated from —2 by a thin, yellow, calcareous siltstone. The rocks in the lower 25 feet are dark-gray, flaggy to massively bedded, lutitic and fine- to medium-grained crystalline limestone. Yellow argillaceous dolomitic segregations commonly occur in the limestone. Upwards the bedding thins; argillaceous partings become more common and the grain size increases.

The upper 30 to 40 feet are marked by an increase in thickness of beds and a decrease in grain size. Thin, green shaly

partings in the upper part of the zone often contain numerous fossils. Yellow segregations in the upper part are prominent and stand out in low relief on weathered surfaces.

This zone is persistent in lithology and thickness in all strike belts. The characteristic yellowish argillaceous blebs or segregations are distinctive and persistent.

Fossils:

Rabbit Valley:

Bryozoan:

Rhombotrypa sp.

Brachiopods:

Hebertella sp.
Rafinesquina sp.
Zugospira modesta (Say)

Chickamauga Valley:

Coral:

Streptelasma sp.

Brachiopods:

Rafinesquina sp.
Rhynchotrema increbescens Hall
Zygospira recurvirostris Hall

Gastropod:

Lophospira sp.

Chattanooga Valley:

Corals:

Streptelasma profundum (Conrad)
Tetradium aff. T. fibratum (Safford)

Bryozoan:

Homotrypa sp.

Brachiopods:

Hebertella sp.
Rafinesquina sp.
Zygospira modesta Say
Z. recurvirostris Hall

Gastropods:

Lophospira medialis (Ulrich & Scofield)
Sibulites aff. S. subelongatus (d'Orbigny)

Cephalopod:

Orthoceras sp.

Lookout Valley:

Corals:

Lambeophylum profundum Conrad Streptelasma profundum Conrad

Bryozoan:

Rhinidictya sp.

Brachiopods:

Rafinesquina sp.
Zygospira modesta Say
Zugospira recurvivostris Hall

Gastropod:

Lophospira sp.

Location of Outcrops:

- 1) On Banks Pond Road about 1600 feet southeast of the bridge, in the East Ridge Quadrangle.
- 2) Along Mill Creek in the northwestern corner of the Kensington Quadrangle.
- 3) At the quarry one and one-half miles north of Cooper Heights in the Durham Quadrangle.
 - 4) Along an abandoned road 1000 feet east of U.S. High-

way 11 and one and one-tenth miles north of the Alabama-Georgia State Line.

5) Along Town Creek 1700 feet west of U. S. Highway 11 just west of Trenton, Georgia.

Zone —2

Thickness:

In Rabbit Valley the zone is 120 feet thick; 116 feet in Chickamauga Valley; 130 feet in Chattanooga Valley; and 134 feet in Lookout Valley.

Description:

In Rabbit Valley the zone is composed entirely of limestone which is predominantly medium-grained, blue-gray and crystalline. The lower 5 feet contain scattered irregularly shaped "pebbles" of brown, fine-grained, argillaceous material. Upward the limestone becomes of coarser grain and bedding becomes more uniform. A Zygospira modesta horizon occurs about 30 feet from the base of the zone. Other fossils occur in this horizon but Zygospira predominates. Above this horizon there are several thin layers of fossiliferous limestone but the fossils do not readily weather out of the limestone and identification is difficult.

In Chickamauga Valley the zone is practically free of shale. Typically the rocks are flaggy crystalline limestone which are often fossiliferous on the weathered surface. Argillaceous, cobbly zones are common and occasional thin layers of limy siltstone occur. Only the limestone is fossiliferous.

About the middle of the zone is a persistent horizon marked by large numbers of **Sowerbyella** and **Hesperorthis tricenaria**. The bedding of the zone is variable but the most common type is where the beds are separated by varying lithologies such as intercalations of silty and argillaceous partings.

In Chattanooga Valley the lower 40 to 50 feet comprise a unit which consists of massive, fossiliferous gray to blue crystalline limestone with occasional thin beds of brownish-gray calcilutite which increase in occurrence so that near the top there is an alternation of thin limestone and calcilutite. Above

this lower unit is a distinctive **Sowerbyella** horizon which is one of the distinctive horizon markers in the section.

Above this unit is a thickness of 30 feet of crystalline limestone with about 15 percent argillaceous material. Several thin beds of "fossil hash" occur, above which occurs another fossil horizon which is made up almost entirely of **Hesperorthis tricenaria** and **Sowerbyella**. Commonly the fossils occur as single valves, rarely with both valves preserved.



Figure 7. Hesperorthis and Sowerbyella coquina in Chickamauga Valley.

The upper 30 feet of the zone consists of alternating layers of flaggy, crystalline, finely-crystalline and lutitic limestone. Thin intraformational conglomerates occur throughout the upper part of the zone near the top of which occurs a third fossil horizon in which **Homotrypa** predominates with a few brachiopod fragments.

In Lookout Valley there is a thick sequence of varying lithologies which can be divided into four units.

The lower unit consists of 12 feet of blue-gray, coarsely-crystalline, massive limestone with occasional thin, black cal-

cilutite layers. Fossils are common but do not weather readily from the rock. Upward the rocks grade into the second unit which is composed of about 50 feet of black, argillaceous, flaggy and thin-bedded limestone. Some crystalline limestone layers occur scattered through the unit. Near the top of the unit thin, highly-argillaceous limestone and thin gray shale appear. Where crystalline beds overlie the lutitic beds, intraformational conglomerates occur in the bottom of the crystalline beds.

The third unit consists of 35 to 40 feet of blue, flaggy, crystalline limestone showing yellow to light-green argillaceous partings in the lower part and an upper part of gray, coarsely crystalline massive limestone similar to that in the lowest unit. This unit contains **Sowerbyella** sp. and **Hesperorthis** horizons in which the fossils are locally oriented perpendicularly to the bedding.

The uppermost unit consists of 40 to 50 feet of alternating black, lutitic, fine, medium, and coarsely crystalline beds 1 to 6 inches thick. The fine-grained beds predominate in the lower part and the coarser beds in the upper part. Some intraformational conglomerates similar to those of the second unit are present.

The **Homotrypa** horizon of Chattanooga Valley is not found in this strike belt. However, a definite horizon with widely scattered specimens of silicified **Homotrypa** occurs near the top.

Fossils:

Corals:

Columnaria (Favistella) halli (Nicholson)
Favistella sp.
F. halli (Nicholson)
Favosites sp.
Tetradium columnare (Hall)

Bryozoa:

Dekayella sp.
Escharopora sp.
Eurydictya multipora Hall
Helopora sp.
Homotrypa sp.

Brachiopods:

Ancistrorhyncha costata Ulrich & Cooper Hesperorthis tricenaria (Conrad)
Oxoplecia holstonensis Willard
Pionodema sp.
P. subaequata (Conrad)
Sowerbyella sp.
Strophomena incurvata (Shepard)
S. planumbona Hall
Rafinesquina sp.
Zygospira sp.
Z. modesta Say
Z. recurvirostris (Hall)

Gastropods:

Liospira sp. Lophospira sp.

Cephalopod:

Orthoceras sp.

Trilobite:

Isotelus sp.

Ostracod:

Leperditia sp.

Location of Outcrops:

- 1) 1400 to 1800 feet southeast of the bridge on Banks Pond Road across Little Chickamauga Creek in East Ridge Quadrangle.
- 2) Along Catlett Gap Road southeastward from its intersection with McLemore Cove Road, Kensington Quadrangle.
- 3) Along Mill Creek in the northwestern corner of the Kensington Quadrangle.
- 4) At the quarry one and one-half miles north of Cooper Heights in the Durham Quadrangle.
- 5) 1500 feet west of U. S. Highway 11 along Town Creek near Trenton, Georgia.

Zone -3

Thickness:

In Rabbit Valley the thickness varies from 12 to 15 feet; in Chickamauga Valley it is fairly constant at 22 feet; in Chattanooga Valley it is 13 feet; and in Lookout Valley it varies from 9 feet in the southern part to 15 feet in the northern part.

Description:

In Rabbit Valley the lower part of this zone consists essentially of light gray-brown, thin-bedded calcilutite with thin, yellow clay partings. The upper part consists of blue-gray medium-grained limestone interbedded with yellow-brown, argillaceous limestone. The zone does not crop out persistently. Fossil occurrence is fragmentary and sparse.

In Chickamauga Valley the zone consists almost entirely of argillaceous limestone. The clay is fairly uniform in distribution through the limestone and the rocks weather to a crumbly mass with a yellowish or gray color. Fossils seem to be absent.

In Chattanooga Valley the zone consists largely of lutitic



Figure 8. Folding in limestone in Work Farm Quarry.

limestone with argillaceous material randomly scattered throughout. A few feet above the lower contact a thin bed of brownish-red clayey limestone is present. The limestone of the upper 5 to 6 feet contains discontinuous lenses of crystalline limestone in which minute fossil fragments occur. No identification of the fossils is possible.

In Lookout Valley the rocks are essentially highly argillaceous, light brown to greenish-gray calcilutites. The distinguishing feature of this zone is the white coating on the weathered surface. Interbedded with the calcilutite are thin lenses of medium-grained, blue, crystalline argillaceous limestone which contains abundant fossil debris.

Fossils:

Corals:

Favistella sp. Favosites sp.

Bryozoa:

Pachidictya sp. Rhinidictya sp.

Brachiopod:

Strophomena planumbona Hall

Trilohite:

Isotelus sp.

Location of Outcrops:

- 1) North of Little Chickamauga Creek, 1000 feet southeast of bridge on Banks Pond Road in East Ridge Quadrangle.
- 2) Along Mill Creek in northwestern part of Kensington Quadrangle.
- 3) One-half mile north of Cloverdale Church in the Sulphur Springs Quadrangle.
- 4) Along a secondary road 1000 feet east of the town square of Trenton, Georgia.

Zone -4

Thickness:

155 feet in Rabbit Valley; 50 feet in Chickamauga Valley; 54 feet in Chattanooga Valley; and 60 feet in Lookout Valley.

Description:

In Rabbit Valley the zone is much thicker than it is to the west and, for convenience of description, it is divided into four units.

The basal unit consists of about 40 feet of dense, dark gray to black, fine-grained limestone that is lutitic in some thin layers. The limestones are separated by thin silt layers. Fossils are not common.

Unit 2 is about 5 feet thick and consists of fine-grained, gray limestone, massively bedded. The distinctive characteristic of this unit is the occurrence of dark gray to black ropy nodules of chert which stand up on the weathered surface of the limestone.

Unit 3 is 45 feet thick and consists of thin-bedded, dark gray, fine-grained limestone with a small amount of argillaceous material. However, shaly layers occur every few inches which cause the rocks to weather into thin slabs. The basal 5 feet of the unit consists of dark gray calcilutite which contains irregularly shaped pebbles of limestone. The entire unit is fossiliferous.

Unit 4, the uppermost part, is 65 feet thick and consists essentially of coarse-grained, crystalline, gray limestone in layers 8 to 18 inches thick with occasional lutitic beds. There are several fossiliferous horizons in this unit but none with dominant forms.

In Chickamauga Valley the zone is also divided into four units. The basal unit consists of 10 feet of massive black calcilutite with argillaceous partings and gray-brown chert nodules randomly scattered throughout.

The next unit above consists of 25 feet of argillaceous dark gray calcilutite. The argillaceous material is either disseminated or segregated into interlocking partings. When weathered the rock is both crumbly and slabby.



Figure 9. Thinly bedded limestone in Rabbit Valley.

The third unit consists of 8 feet of coarsely crystalline, gray limestone composed mainly of fossil fragments some of which are oxidized which lends a speckled appearance to the rock.

The uppermost zone consists of 7 feet of flaggy, gray limestone separated by thin argillaceous partings; a few beds of lutitic limestone occur. Fossils are common but no definite horizon occurs.

In Chattanooga Valley the zone is composed essentially of limestone and calcilutite with frequent argillaceous partings.

In the lower third of the zone the rock is dark gray to black calcilutite with thin argillaceous partings and frequent discontinuous lenses of crystalline limestone which seldom extend more than 10 to 12 feet along the strike before pinching out. Nodules of brownish-black chert also occur in the lower part and outcrops are distinctive.

The remainder of the zone consists of alternations of thin, finely-crystalline gray limestone and gray to black massively bedded calcilutite. Some of the limestone layers are fossiliferous. The top of the zone is marked by a massive bed of

gray, fossiliferous, crystalline limestone.

In Lookout Valley it consists in the lower half of black, flaggy calcilutite which grades upward into massive beds of gray, fine- to medium-grained crystalline limestone. Black chert nodules occur in the middle 15 feet of the zone.

The upper half consists of gray to black massive beds of coarse-grained limestone which shows cross-bedding and contains onlites, fine fossil debris, and small pyrite crystals. On weathering the pyrite produces iron-stained spots which give the rock a speckled appearance.

Argillaceous material comprises from 15 to 25 percent of the rock. Fossil fragments are common but complete specimens are rare.

Fossils:

Sponges:

Cryptophragmus antiquatus (Raymond) Stromatocerium rugosum (Hall)

Corals:

Favosites sp.
Tetradium cellulosum (Hall)

Bryozoan:

Batostoma sp.

Brachiopods:

Ancistrorhyncha sp.

Dalmanella sp.

Fascifera subcarinata Ulrich & Cooper Hesperorthis tricenaria (Conrad)

Pionodema minuscula (Willard)

Rafinesquina trentonensis (Conrad)

Sowerbyella punctostriata (Mather)

Strophomena incurvata (Shepard)

S. planumbona Hall

Zygospira recurvirostris (Hall)

Gastropods:

Liospira progne (Billings)

Lophospira serrulatus (Salter)
Phragmolites fimbriatus Ulrich & Scofield

Cephalopod:

Orthoceras sp.

Trilobites:

Bathyurus sp.
Calliops callicephala (Hall)
Isotelus sp.

Ostracods:

Leperditia sp.
L. fabulites (Conrad)

Location of Outcrops:

- 1) North of Little Chickamauga Creek, 800 feet southeast of bridge on Banks Pond Road in the East Ridge Quadrangle.
- 2) At quarry one and one-half miles north of Cooper Heights in the Durham Quadrangle.
- 3) Along Mill Creek in the northwestern corner of the Kensington Quadrangle.
- 4) One-half mile north of Cloverdale Church in the Sulphur Springs Quadrangle.
- 5) East of U. S. Highway 11 about one-half mile northeast of Alabama-Georgia boundary, Hooker Quadrangle.

Zone -5

Thickness:

15 feet in Rabbit Valley; 13 feet in Chickamauga Valley; 8 feet in Chattanooga Valley; and 10 feet in Lockout Valley.

Description:

In Rabbit Valley this zone consists essentially of gray, finegrained, finely crystalline, thin limestone layers separated by thin shale partings. Many of the layers are highly fossiliferous but the fossils do not weather from the rock and exact identification is extremely difficult. In Chickamauga Valley the lower 7 feet consists of alternating beds of black calcilutite and thin beds of gray crystalline limestone with argillaceous partings between the limestones. The upper 6 feet consist of gray limestone enclosing numerous algae colonies of the genus **Solenopora**. The colonies are small and so plentiful as to give the rock, upon cursory examination, the appearance of a limestone conglomerate.

In Chattanooga Valley it consists almost entirely of a pure, blue-gray, coarse-grained, crystalline limestone and occasional beds of dark gray calcilutite. A profusion of **Solenopora** masses are found in the zone and considering the zone's thinness, the lithology and the **Solenopora** it becomes an excellent marker.

In Lookout Valley it consists of gray, medium-grained, cobbly limestone interbedded with massive beds of gray, coarsely crystalline limestone. The distinctive features in this belt are the persistence of the purity of the limestone and the thickness of the zone along the strike together with the profusion of **Solenopora** colonies. The colonies appear as light gray pebbles and give the limestone a conglomeratic appearance.

Fossils:

Alga:

Solenopora cf. S. compacta (Billings)

Sponges:

Cryptophragmus antiquatus (Raymond)

Corals:

Favosites sp.
Tetradium columnare (Hall)
Tetradium syringoporoides (?)

Bryozoa:

Rhinidictya mutabilis Ulrich

Brachiopods:

Glyptorthis cf. G. bellarugosa (Conrad)
Pionodema sp.
Strophomena sp.

S. planumbona Hall Zygospira recurvirostris Hall

Trilobite:

Isotelus sp.

Ostracod:

Leperditia sp.

Location of Outcrops:

- 1) North of Little Chickamauga Creek, 600 feet southeast of bridge on Banks Pond Road in East Ridge Quadrangle.
- 2) Along Mill Creek in northwestern part of Kensington Quadrangle.
- 3) Along the east side of Georgia Highway 193 one-half mile north of Cooper Heights in the Durham Quadrangle.
- 4) 200 feet east of U. S. Highway 11 at a point about three-fourths mile northeast of Alabama-Georgia boundary, Hooker Quadrangle.
- 5) 1200 feet west of U. S. Highway 11 along Town Creek in Trenton Quadrangle.

Zone ---6

Thickness:

85 feet thick in Rabbit Valley; 40 feet in Chickamauga Valley; 49 feet in Chattanooga Valley; and 15 feet in Lookout Valley.

Description:

In Rabbit Valley the zone may be divided into three units, the lowest consisting of 25 feet of gray, coarse-grained, crystalline limestone with ropy black chert nodules which form on the bedding planes and stand out in relief upon weathering.

Above this unit are about 40 feet which consist of gray, coarse-grained, crystalline limestone in beds 1 to 3 feet thick. The upper 3 feet contain numerous colonies of **Solenopora**. The lower 2 feet is composed of finely banded limestone and thin silt layers.

The upper unit, 20 feet thick, consists of dark gray calcilutite with irregular shale partings. The weathered surface of the rock is blue-gray with small irregularly shaped, brownish spots.

In Chickamauga Valley the rock consists essentially of gray crystalline limestone with some scattered beds of darker gray lutitic limestone. The crystalline layers are often fossiliferous.

In Chattanooga Valley the basal 10 feet are brownish-blue highly argillaceous, finely crystalline and lutitic limestone which weathers to crumbly brown pebbles. This part of the zone is very fossiliferous but no one fossil form predominates. The next 20 feet consist essentially of brown to reddish-brown fissile shale. The remainder of the zone is composed of limestone with less than 5 percent argillaceous material which alternates with dark gray calcilutite.

In Lookout Valley the zone consists of about 15 feet of blue to gray, flaggy, argillaceous, crystalline limestone which weathers to a dull yellowish-brown color. The base of the zone consists of 2 feet of coarsely crystalline, cross-bedded limestone. This zone does not crop out persistently in Lookout Valley.

Fossils:

Brvozoa:

Arthroclema armatum Ulrich Helopora spiniformis (Ulrich) Homotrypa minnesotensis Ulrich Prasopora sp. Rhinidictya mutabilis Ulrich Stictoporella sp.

Brachiopods:

Ancistrorhyncha costata Ulrich & Cooper Dinorthis cf. D. atavoides Willard Glyptorthis bellarugosa (Conrad) Hebertella sp.
Hesperorthis tricenaria (Conrad) Multicostella sp.
Pionodema subaequata (Conrad) Sowerbyella sp.
Zygospira recurvirostris (Hall)

Gastropod:

Lophospira sp.

Cephalopod:

Orthoceras sp.

Ostracod:

Leperditia fabulites (Conrad)

Location of Outcrops:

- 1) North of Little Chickamauga Creek, 600 feet east of bridge on Banks Pond Road in the East Ridge Quadrangle.
- 2) At the quarry one and one-half miles north of Cooper Heights in the Durham Quadrangle.
- 3) 300 feet west of the main road to McLemore Cove one-fourth mile north of Cedar Grove, Durham Quadrangle boundary.
- 4) 100 feet north of Cloverdale Church in Sulphur Springs Quadrangle.

Zone ---7

Thickness:

130 feet in Rabbit Valley; 97 feet in Chickamauga Valley; 90 feet in Chattanooga Valley; and 66 feet in Lookout Valley.

Description:

In Rabbit Valley Zone —7 may be divided into three units. The lowest of which is about 47 feet thick and consists of yellowish-gray, argillaceous, limestone with shaly partings which weathers readily into thin layers. After weathering the limestone surface assumes a blue-gray color. The lower part of this unit is marked by 8 to 10 feet of gray, massive, crystalline limestone in beds 1 to 3 feet thick. In this part of the unit a **Homotrypa** horizon predominates. Unit 2 is about 45 feet thick and is composed entirely of thin, calcareous silt-stones which are red, brownish-red, greenish-yellow and tan in color. The beds are usually less than an inch thick. The

red-colored beds are more resistant to weathering and make a prominent marker. The amount of insoluble material ranges from 28 percent in the yellow beds to 40 per cent in the red beds.



Figure 10. Red and yellow calcareous siltstones along Georgia Highway 151 in Rabbit Valley.

The uppermost unit is 38 feet thick and consists of transitional beds of silty limestone containing about 10 percent insoluble material. This grades upward into dark gray to almost black, fine-grained, thin-bedded limestone with thin, dark, irregular shale partings. This unit is sparingly fossiliferous.

In Chickamauga Valley the zone can best be described by dividing it into four units. The lowest unit comprises 29 feet of dark gray to black calcilutite with scattered thin and irregular shale beds and thin argillaceous partings between calcilutite layers. The uppermost unit is 19 feet thick and consists of black calcilutite which grades upward into crystalline limestone in massive beds. Interspersed with the massive beds are some crumbly, cobbly, and platy layers.

The next higher unit consists of 10 to 12 feet of gray, argil-

laceous limestone at its base. This is overlain by about 20 feet of flaggy calcilutite alternating with thin shale beds.

The third unit is about 20 feet thick and consists of blue, limy siltstone and red and yellow limy mudstone. These rocks are almost entirely free of clay.

In Chattanooga Valley the lower 29 feet consist of brownish-gray, argillaceous, crystalline to lutitic limestone which is fossiliferous; thinly-laminated silty limestone; and some less argillaceous blue-gray limestone which contains dark-brown to black ropy chert nodules.

The middle 30 feet consists of thin-bedded unlaminated, brown, silty limestone most of which is clastic; upon weathering it appears as brownish-red rock similar to siltstone and can best be detected by treatment with acid. Fossils are not numerous.

The upper 30 feet is composed of thick-bedded limestone; in the lower part it alternates with beds of gray calcilutite with fine-textured intraformational conglomerates and in the upper part the massive limestone does not alternate with calcilutite but becomes more fossiliferous and some thin beds are composed almost entirely of fossil debris.

In Lookout Valley, this zone is 66 feet thick and only seldom exposed so that a detailed description of lithology is not reliable. However, the lower 31 feet of thickness grades from thinly-laminated limestone to alternations of blue-gray, fine- to medium-grained crystalline limestone with abundant fossil remains. One fossil horizon shows a large number of **Solenopora** colonies.

The upper 35 feet is composed of thinly-bedded, argillaceous limestone near the base which grades upward into siltstone of red and brown color, much of which is calcareous. Cross-bedding, mud cracks, and ripple marks are common in some exposures. In the northern part of the belt the beds change to blue calcareous sandstone.

Fossils:

Alga:

Solenopora compacta (Billings)

Corals:

Tetradium sp.
T. syringoporoides Ulrich

Bryozoa:

Dekayella praenuntia Ulrich Dictyonella reticulata (Hall) Helopora spiniformis Ulrich Hemiphragmus imperfectus (Ulrich) Nicholsonella sp.

Brachiopods:

Cyclospira sp.

Desmorthis nevadensis Ulrich & Cooper
Doleroides gibbosus (Billings)
Glyptorthis insculpta (Hall)
Hesperorthis sp.
Idiostrophis sp.
Mimella melonica Willard
Rafinesquina minnesotensis Winchell
Resserella sp.
R. rogata (Sanderson)
Rostricelia plena (Hall)
Strophomena sp.
S. planumbona Hall

Gastropods:

Liospira vitruvia Billings Maclurites sp. Ophileta levata (Vanuxem)

Cephalopods:

Gonioceras anceps Hall Michelinoceras sociale Hall

Ostracod:

Leperditia cf. L. fabulites (Conrad)

Location of Outcrops:

1) In the west flowing tributary of Hurricane Creek 500 feet east of Georgia Highway 151, eight-tenths mile south of the Tennessee-Georgia boundary, Ringgold Quadrangle.

- 2) Along Mill Creek in the northwestern corner of the Kensington Quadrangle.
- 3) One-third mile north of Cooper Heights in the Durham Quadrangle.
- 4) 200 feet east of U. S. Highway 11 about three-fourths mile northeast of the Alabama-Georgia boundary, Hooker Quadrangle.
- 5) Six-tenths mile north of Cloverdale Church in the Sulphur Springs Quadrangle.

Zone -8

Thickness:

28 feet in Rabbit Valley; 12 feet in Chickamauga Valley; 20 feet in Chattanooga Valley; and absent in Lookout Valley.

Description:

In Rabbit Valley the basal 8 to 10 feet consist of gray, massive, coarsely crystalline limestone in beds 1 to 3 feet thick. Above this are 10 to 12 feet of dark gray, massive lutitic limestone which contains numerous white calcite "eyes." Above the lutitic limestone is about 8 feet of light gray, fine-grained, crystalline limestone which contains a fossiliferous horizon in which **Homotrypa** fragments predominate.

In Chickamauga Valley the entire 12 feet of the zone is composed of pure, light-gray calcilutite in massive beds. Insoluble material varies from 4 to 12 percent. Numerous stylolites are present.

In Chattanooga Valley the zone consists of brittle, pure, massively bedded, light gray calcilutite with numerous small but conspicuous white calcite "eyes". On some exposures weathering has produced a chalky coating which gives an almost white color to the rock. Fossils are rare.

In Lookout Valley this zone does not crop out.

Fossils:

Coral:

Favistella sp.

Bryozoa:

Homotrypa sp.

Brachiopods:

Cyclospira sp.

Protozyga sp.

Zygospira sp.

Gastropod:

Lophospira sp.

Location of Outcrops:

- 1) East of Little Chickamauga Creek 2000 feet east of Banks Pond in the East Ridge Quadrangle.
- 2) Along Mill Creek in northwestern corner of Kensington Quadrangle.
- 3) At the northeast corner of road intersection at High Point in the Kensington Quadrangle.

Zone —9

Thickness:

15 feet in Rabbit Valley; 37 feet in Chickamauga Valley; 47 feet in Chattanooga Valley; and 50 feet in Lookout Valley.

Description:

In Rabbit Valley the most distinctive feature is the presence of brownish-black chert nodules of irregular shape which occur in the massively bedded, dark blue-gray, fine-grained limestone. Small irregularly shaped, white calcite "eyes" also occur in the limestone. The chert may be ropy of spherical shape and stand in relief above the weathered surface of the limestone.

In Chickamauga Valley the zone consists of massive, pure, gray crystalline limestone at the top of the zone with argillaceous material increasing slightly toward the base. The presence of ropy and nodular chert which weathers brownish-black make the zone a distinctive marker. Thin layers composed essentially of fossil debris occur.



Figure 11. Black chert "ropes" west of Georgia Highway 151 at Friendship Church.

In Chattanooga Valley the upper 15 feet are composed of massively-bedded, pure, gray, crystalline limestone with brownish-black ropy chert nodules which ramify along bedding planes. The lower 32 feet consist of massive, black calcilutite with interspersed argillaceous bands. Near the overlying limestone contact the calcilutite carries nodules of ropy chert but not as many as occur at the top of the zone.

In Lookout Valley the upper 20 feet consist of gray, massively bedded, fine-grained crystalline limestone in which numerous brownish-black ropy chert nodules occur.

The lower 30 feet consist of black, fine-grained, massive beds of limestone which are interrupted at intervals of 1 to 4 inches by irregular, dark, silty dolomitic layers. Some fossils occur in the lower part of the zone.

Fossils:

Coral:

Favistella sp.

Brachiopods:

Rafinesquina cf. R. deltoidea (Conrad) Strophomena incurvata (Shepard) S. tennesseensis Willard Zygospira sp.

Cephalopod:

Michelinoceras multicameratum Emmons

Ostracods:

Unidentified

Location of Outcrops:

- 1) A few yards west of Georgia Highway 151 in the west flowing tributary of Hurricane Creek eight-tenths mile south of the Tennessee-Georgia boundary, Ringgold Quadrangle.
- 2) Along the intersection of West Chickamauga Creek and the road east from Thurman Cemetery in the Cedar Grove Quadrangle.
- 3) One-third mile north of Cooper Heights in the Durham Quadrangle.
- 4) 200 feet east of U. S. Highway 11 about one-half mile northeast of the Alabama-Georgia boundary, Hooker Quadrangle.

Zone --- 10

Thickness:

135 feet in Rabbit Valley; 238 feet in Chickamauga Valley; 203 feet in Chattanooga Valley; and 218 feet in Lookout Valley.

Description:

Zone —10 in Rabbit Valley consists of massive, blue-gray to almost black calcilutite in the lower third; of gray, crystalline limestone with silt partings which help the limestone weather into thin slabs in the middle third; the upper third consists of dark gray calcilutite which is massively bedded and weathers to slabs 3 to 8 inches thick. The middle third

is fossiliferous and fossils weather from the rock. The lower part is also fossiliferous but none weather out.

In Chickamauga Valley the rock is essentially dark gray to black calcilutite with thin argillaceous partings separating the massive beds. Toward the bottom of the zone silt gradually replaces the argillaceous material. Fossils are not common.

In Chattanooga Valley the zone consists of a monotonous sequence of dark gray to black calcilutites separated by argillaceous partings. The partings are not uniform and their closeness causes the rock to break either into thin slabs of a few inches in thickness or into thick blocks of 2 to 3 feet. Near the base the rocks are more argillaceous. Mud cracks are common at several horizons in the lower 50 feet. Argillaceous material diminishes toward the top and where the limestones are purer some scattered fossil fragments occur.

In Lookout Valley the lower 15 to 20 feet consist of thinbedded dark gray calcilutite separated by thin, black argillaceous partings. Argillaceous material increases toward the middle where the partings assume a yellowish-brown color. Some mud cracks occur at various horizons in the lower 30 feet.

Upward the argillaceous material almost disappears; the beds become thicker and weathered blocks are often 3 feet or more thick. Fossils occur sporadically through the zone. Near the top are some thin beds of crystalline limestone in which fossil debris is plentiful.

Fossils:

Alga:

Solenopora compacta (Billings)

Coral:

Favistella sp.

Bryozoa:

Escharopora subrecta Ulrich Rhinidictya mutabilis Ulrich

Brachiopods:

Dinorthis sp.
Glyptorthis sp.
Pionodema minuscula (Willard)
Rafinesquina sp.
Rostricellula sp.
Strophomena tennesseensis Willard
Valcourea sp.
Zygospira recurvirostris (Hall)

Gastropods:

Helicotoma tennesseensis (Ulrich & Scofield)
Raphistoma peracutum Ulrich & Scofield

Cephalopods:

Cyclostomiceras cassinense (Whitfield)
Gonioceras sp.

Trilobite:

Dipleura dekayi Green

Ostracod:

Bathocypris cylindrica (Hail)

Location of Outcrops:

- 1) In a small west flowing tributary to south Chickamauga Creek 800 to 1200 feet west of Georgia Highway 151 north of Ringgold, Georgia.
- 2) Three-fifths mile north-northeast of Cooper Heights in Durham Quadrangle.
- 3) Six-tenths mile north of Miller Cemetery in Sulphur Springs Quadrangle.

Zone ---11

Thickness:

In Rabbit Valley it is 258 feet; 69 feet in Chickamauga Valley; 80 feet in Chattanooga Valley; and 120 feet in Lookout Valley.

Description:

In Rabbit Valley the rock is predominantly (80 percent) calcareous siltstone which alternates from maroon to yellow on the outcrops. Bedding is both thin and massive but the thin variety predominates. The red and yellow beds do not grade into each other along the strike but maintain their entity.

The red beds contain more argillaceous material than any others; the insoluble residue amounting to 41.4 percent. For the yellow horizons it is 24 to 30 percent and for the thin, mud-cracked limestones, of the upper third of the zone, it is 8.5 percent. The limestone near the top is thinly bedded, blue-gray, fine- to medium-grained, and fairly argillaceous.



Figure 12. Mud cracks in Rabbit Valley.

In Chickamauga Valley the rock is characterized by red and yellow alternating horizons of calcareous siltstone. Some almost pure limestone beds exist but are few and scattered. Thirty-eight percent of the zone is siltstone, both red and yellow; 32 percent alternating pure and highly argillaceous limestone; 17 percent is of pure limestone in beds thicker

than 1 foot; and 13 percent in beds of argillaceous limestone less than 1 foot thick.

Fossils are rare but some recognizable forms occur in the red and yellow beds.

In Chattanooga Valley the lower half of the zone is highly argillaceous and the limestone shows mud cracks. Red and yellow beds are common but red predominates. Upward the beds decrease in argillaceous material and the partings become thinner, the mud cracks and red color disappear. Near the top, however, the argillaceous material again increases, the red color returns, and mud cracks again become common.

The red horizons are not persistent along the strike and and disappear occasionaly without any recognizable cause. Fossils are poorly preserved.

In Lookout Valley the lowest member is a light gray, massively bedded, friable calcilutite, which grades upward into more argillaceous rocks.

The beds of the middle portion are light-gray calcilutite and contain yellow laminae, mud cracks, and occasional intraformational conglomerates. Olive-drab, crumbly, very argillaceous lutitic beds with a white chalky crust occur in association with the mud-cracked layers.

Near the top an occasional bed of black calcilutite occurs but in general the dark-colored limestone is absent. Three beds of yellow, silty limestone occur interbedded with the calcilutite in the upper part of the zone. Fossils are rare.

Fossils:

Coral:

Favistella sp.

Brachiopod:

Lingula sp. Strophomena planumbona Hall

Cephalopod:

Orthoceras so.

Location of Outcrops:

- 1) 800 feet west of Georgia Highway 151 at Friendship Church in the northern part of Ringgold Quadrangle.
- 2) Three-fifths mile north-northeast of Cooper Heights in the Durham Quadrangle.
- 3) Along an old logging road 1400 feet southwest of Cloverdale Church in Sulphur Springs Quadrangle.

Zone —12

Thickness:

112 feet in Rabbit Valley; 54 feet in Chickamauga Valley; 54 feet in Chattanooga Valley; and 30 feet in Lookout Valley.

Description:

In Rabbit Valley the lower third consists of light-gray, dense, fine-grained limestone containing several thin layers of fossil debris but no identifiable fossils. Scattered throughout the lower third are irregularly shaped pebble-size masses of **Monticulopora** sp. The silt content of the rocks in this part of the zone is about 7 percent.

The upper two-thirds of the zone consists of thick-bedded, gray, calcilutite with numerous white to almost colorless calcite "eyes".

In Chickamauga Valley the lower one-third of the zone consists of nearly pure, light-gray to dark-gray calcilutite. The argillaceous content increases upward until in the middle portion beds of yellow argillaceous limestone occur.

The upper part of the zone is similar to the lower part except the color of the calcilutite becomes almost black. Fossil debris occurs at various horizons in the lower part of the zone. Identification is difficult.

In Chattanooga Valley the basal 9 feet are brownish-gray, highly argillaceous, dolomitic limestone and the silt and clay are colored in various shades of brown and yellow. Fossils in this part are very abundant. The next 21 feet crop out in scattered exposures which are all highly argillaceous and dolomitic and the clay and silt occur as segregations. The

upper 24 feet consist of massively bedded, light gray, dense, very fine-grained limestone which grades upward into light gray calcilutite. The upper limit of the zone is a black, fossiliferous, fine-grained limestone.

In Lookout Valley the zone consists of dark gray, mediumand fine-grained limestone. The insoluble residue in this rock is about 5 percent. The change from limestone to the calcilutite of Zone —11 is gradational.

Fossils:

Bryozoa:

Monticulipora sp.

Brachiopod:

Hesperorthis sp.

Cephalopod:

Orthoceras sp.

Location of Outcrops:

- 1) 2000 feet west of Georgia Highway 151 near Friendship Church in the Ringgold Quadrangle.
- 2) At the intersection of Coulter Branch and the main road in Chattanooga Valley, one-half mile southwest of Coulter Cemetery in the Durham Quadrangle.
- 3) 1500 feet southwest of Cloverdale Church in Sulphur Springs Quadrangle.
- 4) 500 feet north of State Line Church on U. S. Highway 11 just at the Alabama-Georgia boundary, Hooker Quadrangle.

Zone —13

Thickness:

124 feet in Rabbit Valley; 149 feet in Chickamauga Valley; 86 feet in Chattanooga Valley; and 230 feet in Lookout Valley.

Description:

In Rabbit Valley the bottom part consists of light-gray, fine-grained massively bedded limestone which in some horizons is dolomitic. Chert layers 1 to 4 inches thick of a light blue or milky gray color occur in all exposures more than 1 foot thick; the chert makes up about 10 percent of the entire lower part of the zone. The basal part of the zone is at the top contact of the Knox dolomite.

The upper half consists of mottled blue-gray, green, purple, and pink limestone which makes it a distinctive marker. Color varies along the strike. Bedding is fairly uniform throughout the upper part.

In Chickamauga Valley the lower 104 feet consist of alternating light gray limestone, darker gray dolomite and dolomitic limestone with massive beds. Yellow mottling is frequent on the few beds of calcilutite which occur in the section.

The upper 45 feet consist of massive beds of limestone which are mottled in shades of red, purple, gray, green, and yellow. Some silt and small sandy lenses occur and at one horizon detrital chert of white color and angular shape is found. Some horizons are fossiliferous.

In Chattanooga Valley the basal unit of 28 feet is composed of interbedded chert conglomerates and reddish-brown fissile shales, slightly fossiliferous. Above this unit are 30 feet of red, yellow, and brown mottled sandy silts and silty clays. Upward these rocks grade into gray, argillaceous, finegrained, dolomitic limestone. Most of the argillaceous material is silt and the dolomite appears in association with it. Fossils are not common.

In Lookout Valley the base is marked by an irregular bed of basal clastics composed of rounded quartz pebbles and sand, rounded pebbles of lutitic limestone, black subangular chert with a calcareous cement. Above the basal clastics are 40 feet of light-gray to yellow calcilutite with beds 1 to 3 feet thick. Some thin-bedded calcilutites and medium-grained dolomites are interspersed in the 40 feet.

The calcilutite grades upward into dark-gray, massive, coarsely crystalline dolomite which in turn grades upward

into fine-grained dolomite and yellow to brown, fine- to medium-grained dolomitic limestone. The upper 10 feet is marked by light-yellow, silty limestone which grades into the purer limestone comprising the upper 130 feet of the zone.

The upper part consists of gray, massive, fine- to mediumgrained limestone containing abundant helicoid and planospiral gastropods and other fossil debris. At the top of the zone the limestone becomes light yellow to green in color.

Fossils:

Alga:

Cryptozoon

Coral:

Lichenaria sp.

Bryozoa:

Callopora pulchella? Monticulopora sp.

Brachiopods:

Finkelnburgia sp.
Rostricellula rostrata Ulrich & Cooper

Gastropods:

Hormotoma sp.
H. bellicincta (Hall)
Lecanospira sp.
Lophospira sp.
Maclurites sp.
Raphistoma sp.
Sibulites sp.

Cephalopod:

Orthoceras sp.

Location of Outcrops:

1) West of Georgia Highway 151 along a west flowing tributary of Chickamauga Creek, slightly northwest of Benchmark 120 in Ringgold Quadrangle.

- 2) In central portion of the northeast rectangle of the Cedar Grove Quadrangle.
- 3) 300 feet northeast of Cedar Grove Church in the Cedar Grove Quadrangle.
- 4) 150 feet east of Cloverdale Church along Lookout Creek in Sulphur Springs Quadrangle.

CONCLUSIONS

The depositional break between —11 and —12 Zones is more pronounced than the break between the base of —13 and the Knox dolomite. As suggested by Munyan (1951), the lithologic change above the Newala might be a more logical place to begin the Ordovician than lower in the Knox Group. Here this sharp lithologic change is considered to represent the beginning of the middle Ordovician.

The top of the Ordovician sequence becomes progressively more silty in most areas and the beds grade imperceptibly into the Silurian. This trend culminates with the deposition of the massive White Oak Sandstone member

The north-south lithologic characteristics of the different zones remain relatively constant in all strike belts with the exception of the Rabbit Valley Belt. Here the northern three-fourths resembles the western belts and the southern one-fourth is similar to Mill Creek Valley. Considerable thickening and thinning occurs in many of the zones along the strike.

There is an obvious difference between the strata of the Mill Creek Strike Belt and those exposed in Rabbit Valley and the belts farther to the west. The correlation of the near-shore strata with the offshore strata is based entirely upon the bentonite horizon and the immediately underlying strata. Quartzite occurs below the bentonite in Mill Creek Valley and a green chert layer lies beneath it in the other strike belts. In only one place were we able to trace one into the other and thus assure ourselves of the contemporaneity of the bentonites. In Rabbit Valley, the bentonite and green chert can be traced southward into the bentonite and quartzite layer at Smith Gap. No other horizon can be traced from Mill Creek to Rabbit Valley, however, the overall relationships form the basis for certain generalities and inferences.

The siltstones and sandstones of the Near-Shore Facies in Mill Creek Valley show little variation from bottom to top. The Offshore Facies contains some zones which maintains a constant character and others which vary considerably across the strike.

In the middle Ordovician —1 and —2 Zones remain rela-

tively constant from Rabbit Valley westward. Zones —4, —5, —6, —8, and —9 show only minor fluctuations in lithology and thickness from east to west. Zones —3, —7, and —11 grade from calcareous siltstone to argillaceous calcilutite from Rabbit Valley through Lookout Valley.

In the upper Ordovician, the layers of the O Zone (overlying the bentonite) grade from red siltstone to red argillaceous calcilutite to yellow and green argillaceous calcilutite from Rabbit Valley westward to Lookout Valley. The lithologic characteristics of the plus zones remain rather constant with only minor deviations.

At the close of Knox time siltstones, correlative of Blackford in east outcrops, were deposited. These grades westward into argillaceous calcilutite, and thin rapidly between Rabbit Valley and Chickamauga Valley. This evidently represents relatively shallow water deposition because of the high percentage of mud and shallow water depositional features such as mud cracks and sand-size clastics.

As seas deepened westward from Rabbit Valley, limestones predominate with minor transgressions of calcareous siltstones and argillaceous calcilutites which in general become thicker and more silty toward the east. This trend culminated in —1 and —2 Zones where the beds are almost pure limestone.

The seaway became shallow at the time of the deposition of 0 horizon when conglomeratic quartzites were being deposited in Near-Shore Facies and ripple marks and animal tracks were preserved in lime muds of Offshore Facies immediately prior to the deposition of the bentonite.

The seaway became progressively deeper in the Offshore area during deposition of Zones +1 through +7 with some silty calcilutites being deposited as varves. During the same period sandstones and siltstones were being deposited in the Near-Shore area.

Late in the Ordovician the seas again became shallow and the limestones grade transitionally into the sandstones and siltstones of the lower Silurian.

During the middle Ordovician transgression and regression occurred with first the Near-Shore sediments extending

throughout the area and then again restricted to the Mill Creek Belt.

During upper Ordovician the line of separation between the Near-Shore and Offshore Facies lay along the western boundary of the Tunnel Hill Quadrangle and swung to the west of Taylor Ridge south of Maddox Gap.

It is inferred that during the entire Ordovician a trough roughly paralleling the shore line existed in the area of the easternmost exposures. This trough (Mill Creek Valley) was filled with the clastic sediments and only a small amount of calcium was precipitated. At the same time limestones were being deposited in the outer portion of the trough (Rabbit Valley) and thinning westward over the barrier (Chickamauga and Chattanooga Valley) and thickening again in Lookout Valley. Apparently since the seas were relatively clear as a result of the settling of most of the clastics in the trough, the strata are comprised largely of impure limestones. Only during relatively short durations of time were conditions such as to allow the silts and muds to spill over outside the trough area.

Although a few scattered fossil horizons are present in the Near-Shore Facies, the organic life was greatly more abundant outside the area of heavy clastic deposition.

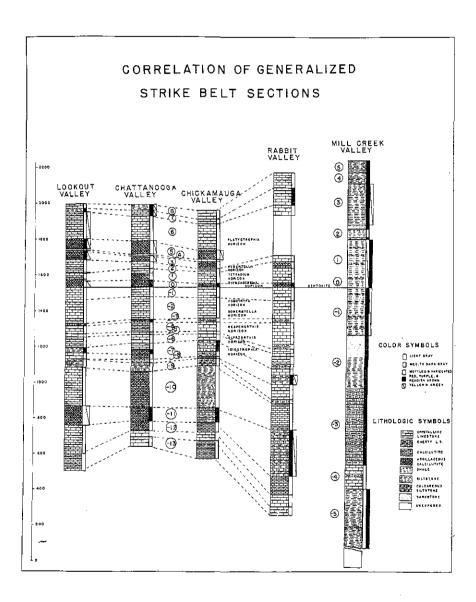
In some horizons of the Offshore Facies, the fossils are completely preserved indicating conditions of quiescense; in others the fossils are present only as fragments and indicate rigorous current action. Fossils are almost completely absent from the red and limy siltstones and silty limestones.

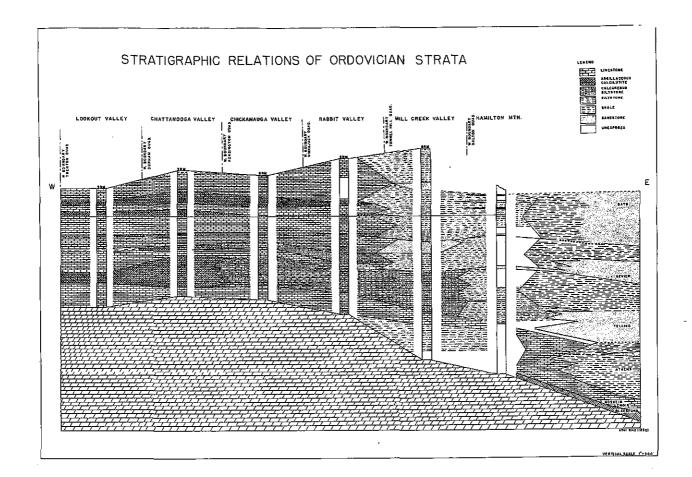
Offshore Facies

Butts' Classification:

atts Ciassification.	Oligital A acies
Sequatchie	+7 and $+8$
Maysville	+6
${f Trenton}$	+5 to -2
Moccasin	—3
Lowville	—4 (in part)
Lebanon	<i>—</i> 4, <i>—</i> 5, <i>—</i> 6
Lenoir	 7
Mosheim	—8
Murfreesboro	<u>9</u> , <u>10</u> , <u>11</u>
Newala	-12 and -13

Near-Shore Fa	cies Munyaı	n King
+5 $+4$:
+3	·	
+2		
$^{+1}_0$	Bays	Davo
<u>1</u>	Days	Bays
_2	Sevier	Sevier
-3	"Ottose	e" Tellico
<u>4</u>	"Holsto	on''
	"Lenoir	
5	"Moshe Blackt	
~	Ditton	or a midito





SELECTED REFERENCES

- Allen, A. T. and Lester, J. G. (1954) Contributions to the Paleontology of Northwest Georgia, Ga. Geol. Survey, Bull. 62.
- Bassler, R. S. (1932) The Stratigraphy of the Central Basin of Tennessee, Tenn. Geol. Survey, Bull. 38, p. 268.
- Butts, Charles (1926) Geology of Alabama, The Paleozoic Rocks, Ala. Geol. Survey, Spec. Rpt. 14.
- Butts, Charles (1940) Geology of the Appalachian Valley in Virginia, Va. Geol. Survey, Bull. 52.
- Butts, Charles (1948) Geology and Mineral Resources of the Paleozoic Area in Northwest Georgia, Ga. Geol. Survey, Bull. 54.
- Cooper, B. N. (1941) Athens Equivalents Northwest of Clinch Mountain in Southwest Virginia, (Abst.), Geol. Soc. Am., Bull., vol. 52, p. 1893.
- Cooper, B. N. and Prouty, C. E. (1943) Stratigraphy of the Lower Middle Ordovician of Tazewell County, Virginia, Geol. Soc. Am., Bull., vol. 54, p. 819-886.
- Cooper, B. N. (1945) Stones River Equivalents in the Appalachian Region, Jour. Geol., vol. LIII, p. 262-275.
- Cooper, B. N. and Cooper, G. A. (1946) Lower Middle Ordovician Stratigraphy of the Shenandoah Valley, Geol. Soc. Am., Bull., vol. 57, p. 55.
- Fox, P. P. and Grant, L. F. (1944) Ordovician Bentonites in Tennessee and Adjacent States, Jour. Geol., vol. LII, p. 319-332.
- Hayes, C. W. (1902) The Rome Folio, U. S. Geol. Survey, Geol. Atlas, No. 78.
- Huffman, G. G. (1945) Middle Ordovician Limestones from Lee County, Virginia to Central Kentucky, Jour. Geol., vol. LIII, p. 145-174.
- Kay, G. M. (1937) Stratigraphy of the Trenton Group, Geol. Soc. Am., Bull., vol. 48.
- Kay, Marshall (1948) Summary of Middle Ordovician Bordering Allegheny Synclinorium, Amer. Assoc. Petrol. Geol., Bull., vol. 32, p. 1397-1416.
- King, Philip B. (1950) Tectonic Framework of Southeastern United States, Amer. Assoc. Petrol. Geol., Bull., vol. 34, p. 635-671.
- McFarland, A. C. and White, W. H. (1948) Trenton and Pre-Trenton of Kentucky, Amer. Assoc. Petrol. Geol., Bull., vol. 32, p. 1627-1646.
- Munyan, A. C. (1951) Geology and Mineral Resources of the Dalton Quadrangle, Georgia-Tennessee, Ga. Geol. Survey, Bull. 57.
- Neuman, R. B. (1951) St. Paul Group: A Revision of the "Stones River" Group of Maryland and Adjacent States, Geol. Soc. Am., Bull., vol. 62, p. 267-324.
- Prouty, C. E. (1948) Trenton and Sub-Trenton Stratigraphy of Northwest Belts of Virginia and Tennessee, Amer. Assoc. Petrol. Geol., Bull., vol. 32, p. 1596-1626.
- Raymond, P. E. (1920) Middle Ordovician of Virginia and Tennessee, (Abst.), Geol. Soc. Am., Bull., vol. 31, p. 137.
- Rosenkrans, R. R. (1936) Stratigraphy of Ordovician Bentonite Beds in Southwestern Virginia, Va. Geol. Survey, Bull. 46, p. 85-112.
- Ulrich, E. O. and Schuchert, C. (1902) Seas and Barriers of Eastern North America, N. Y. Museum, Bull. 52, p. 633-662.
- Ulrich, E. O. (1911) Revision of the Paleozoic Systems, Geol. Soc. Am., Bull., vol. 22, p. 281-680.
- Wilson, C. W. (1949) Pre-Chattanooga Stratigraphy in Central Tennessee, Tenn. Geol. Survey, Bull. 56.

INDEX

Abstract1	Cooper Heights Quarry Section 41	1
Abstract 1 Acknowledgments 5	Cooper Heights No. 2 Section 41, 42	2
Algae24, 81, 86, 92, 99	Cornulites flexus	
Allen and Lester 5	Cryptophragmus antiquatus 79, 81	1
Amplexopora columbiana 50	Cruptozoon 99	9
Ancistrorhynca sp 79	Cyclospira sp. 87. 89	9
Ancistrorhynca costata 19, 74, 83	Cyclostomiceras cassinense 95	3
Archeorthis sp 62	Cyrtoceras sp 52	2
Arthroclema armatum83	Cyrtoceras vallandinghami 52	2
Atactoporella sp50	Dalmanella sp. 79 Dekayella sp. 54, 75	9
Augustoceras sp52	Dekayella sp. 54, 78	3
Bathocypris cylindrica	Dekauella praenuntia 8'	7
Bathyurus sp 80	Dekavella ulrichi 5	.1
Batostoma sp79	Dekayia aspera5	1
Batostoma implicatum62	Descriptions of measured sections	6
Batostoma magnapora 54	Desmorthis nevadensis8	7
Batostoma minnesotense 59, 62	Dictyonella reticulata8	7
Batostoma varum 59	Dinorthis sp. 99 Dinorthis atavoides 8	3
Batostoma winchelli 59	Dinorthis atavoides8	3
Benchmark 120 Section 28, 33	Dipleura dekayi9;	3
Bentonite 1, 6, 9, 10, 11, 13, 14, 15, 19, 26, 28, 30, 31, 32, 33, 31, 32, 32, 41	Doleroides gibbosus8	7
15, 19, 26, 28, 30, 31, 32, 33,	Dug Gap Section1	1
34, 35, 36, 37, 38, 39, 40, 41, 44, 45, 63, 64, 65, 66, 102	$Eridotrupa$ sp. 51 $^{\circ}$ 5.	4
44, 45, 63, 64, 65, 66, 102	Eridotrypa mutabilis5	1
Bethel Church Section 34, 39	Escharopora sp6	5
Butts, Charles 5, 103	Escharopora falciformis 5	1
Bussonchia sp 52	Escharopora subrecta 9 Eurydictya multipora 7	2
Bussonchia intermedia 52, 57	Eurydictya multipora 7:	3
Calliops callicephala80	Fascifera subcarinata 62, 78 Favistella sp. 73, 76, 88, 90	9
Callopora andrewsi 51	Favistella sp 73, 76, 88, 90	Ι,
Callopora dalei51	92, 91	5
Callopora dumalis54	Favistella halli 73, 76, 79, 8	3
Callopora goodhuensis 54	Favosites sp. 73, 76, 79, 8	1
Callopora multitabulata 59	Finkelnburgia sp. 99	9
Callopora pulchella 99	Flexicalymene sp. 55	2
Callopora ramosa51	Friendship Church Section 2	6
Callopora ramosa var. rugosa 51	Furnace Creek Section1	2
Callopora sigillaroides51	General geology of area	4
Callopora subnodosa 51	Glyptorthis sp9	13
Camarotoechia sp. 19, 22	Glyptorthis bellarugosa	3
Chaetetes sp. 59 Chattanooga Valley 1, 6, 7, 47, 48,	Glyptorthis insculpta8	7
Chattanooga Valley _ 1, 6, 7, 47, 48,	Gonioceras sp. 9	3
49, 50, 53, 54, 55, 58, 60, 61,	Gonioceras ancers 8	7
63, 64, 66, 67, 68, 71, 75, 78,	Hallopora dalei5	1
49, 50, 53, 54, 55, 58, 60, 61, 63, 64, 66, 67, 68, 71, 75, 78, 80, 81, 82, 83, 84, 86, 88, 90, 91, 92, 93, 95, 96, 97, 98, 103.	Hamilton Mountain Hayes, C. W. Hebertella sp17, 54, 62, 65,69	8
91, 92, 93, 95, 96, 97, 98, 103.	Hayes, C. W.	4
105, 106	Hebertella sp17, 54, 62, 65,69	Э,
Chielzomougo Creek Section 29		
Chickamauga Valley	Hebertella borealis51, 54, 6	2
48, 49, 50, 53, 55, 58, 60, 61,	Hebertella frankfortensis 48, 51	1,
63, 64, 66, 67, 68, 71, 75, 77,	54. 5'	7
80, 81, 82, 83, 84, 85, 88, 89,	Hebertella occidentalis 51, 54, 5	7
91, 92, 93, 94, 96, 97, 98, 102, 103, 105, 106	Hebertella sinuata 48. 5	1
103, 105, 106	Helicotoma tennesseensis9	3
Columnaria halli	Helicotoma tennesseensis 9 Helopora sp. 7 Helopora spiniformis 83, 8	3
Conclusions101	Helopora spiniformis 83, 8	7
Constellaria sp. 51, 54	Hemman hard commune amon entertare X	7
Constellaria florida 51	Hesperorthis sp65, 87, 9	7
Constellaria prominens 51	Hesperorthis sp. 65, 87, 9 Hesperorthis tricenaria 17, 71, 72 73, 74, 79, 8 Heterotrypa frondosa 5	2,
Constellaria varia	73, 74, 79, 8	3
Cooper, B. N. and Prouty 5	Heterotrypa frondosa5	1

INDEX—(Cont'd)

Heterotrypa parvulipora	51	Multicostella sp 83
Hog Jowl Creek Section	38	Munyan, A. C.
Homotrypa sp 51, 62, 69,72,	73,	Near-Shore Facies 5, 6, 8, 101, 103
84, 88,	89	Near-Shore Zones16
Homotrypa cincinnatiensis		Zone +5 16
Homotrypa curvata	51	Zone +416
Homotrypa curvata var. praecipta	54	Zone +317
Homotrypa cylindrica		Zone +217
Homotrypa flabellaris		Zone +118
Homotrypa grandis		Zone 019
Homotrypa minnesotensis		Zone —1 20
Homotrypa obliqua		Zone —2 22
Homotrypa subramosa	00	Zone —3
Hormotoma sp. 52, 57, 59,	99	Zone —424
Hormotoma bellicincta		Zone —5 25
Hormotoma gracilis		New Hope Church Section8
Horn Mountain Section 13,		Nicholsonella sp87
Idiostrophia sp.	87	Offshore Facies 6, 26, 103
Introduction	2	Offshore Zones
Isochillina sp.	59	Zone +8 47
Isochillina nelsoni	57	Zone +7 48
Isotelus sp 74, 76, 80,	82	Zone +6 50
Johns Mountain Section 13,		Zone +552
Lambeophyllum profundum	70	Zone +4 53
Lecanospira sp.	99	Zone +355
Leperditia sp 59, 62, 80,		Zone +258
Leperditia fabulites 57, 80, 84,		Zone +1
		Zone 063, 66
Leptotrypa clavis	51	Zone —1 67
Lichenaria sp.		Zone —2 71
Lingula sp.	70	Zone —3 75
Liospira sp 52, 55,	74	Zone —4
Liospira progne	79	Zone —580
Liospira vitruvia	87	Zone —6 82
Location of area	. 2	Zone —784
Lookout Valley 1, 6, 7, 26, 47, 49, 50, 53, 54, 55, 56, 58,	48,	Zone —8 88
49, 50, 53, 54, 55, 56, 58,	60,	Zone —9 89
61, 63, 65, 66, 67, 68, 70,	71,	Zone —10 91
61, 63, 65, 66, 67, 68, 70, 72, 75, 76, 77, 79, 80, 81,	82,	Zone —11 93
83, 84, 86, 88, 89, 90, 91,	92,	Zone —12 96
93, 95, 96, 97, 98, 103, 105, 1	.06	Zone —13 97
Lophospira sp 55, 59, 62, 69,	74.	Ophileta levata
84, 89,	99	Orthooceras sp 55, 62, 66, 70, 74,
Lophospira bowdeni		80, 84, 95, 97, 99
Lophospira medialis	70	Orthorhynchula sp 17
Lonhoenira serralatus	ŔΝ	Orthorhynchula linneyi 19, 51
Lophospira serrulatus	aa	Oxoplecia holstonensis
Modder Con Section	20	Pachydictya sp
Maddox Gap Section	10	Dashadistas fallata 69 65
Master's Pasture Section	14	Pachydictya follata
Method of Zonation	50	Petigophora sp. 48, 51
Michelinoceras sp.	52	Phragmolites fimbriatus 80
Michelinoceras multicameratum		Pigeon Mountain 35
Michelinoceras sociale		Pionodema sp
Mill Branch Section	40	Pionodema minuscula 79, 93
Mill Creek Section Mill Creek Valley 1, 7, 15, 21,	10	Pionodema subaequata 74, 83
Mill Creek Valley _ 1, 7, 15, 21,	63,	Platystrophia sp 17
101, 103, 105, 106	3	Platystrophia acutilirata 48
Mimella melonica	87	Platystrophia colbiensis 51
Monotruna intabulata	51	Platystrophia colbiensis mutata 51
Monticulopora sp. 96, 97,	99	Platystrophia crassa51
Morganville Section 44	46	Platustrophia elegantula 51

INDEX-(Cont'd)

Platystrophia juvensis 51	Rostricellula plena8'
Platystrophia laticosta 51	Rostricellula rostrata 99
Platystrophia ponderosa 48, 51	Sibulites subelongatus 70
Platystrophia precursor 51	Sibulites sp. 99
Platystrophia strigosa51	Smith Gap Section3
Platystrophia sublaticosta 51	Solenopora sp24, 8
Platystrophia trentonensis 57	Solenopora compacta 81, 86, 9
Discount Waller Continue Of	Conservation on 10 99 79 79
Pleasant Valley Section 27	Sowerbyella sp 19, 22, 72, 73
Plectorthis fissicosta	74, 8
Plectorthis plicatella51	Sowerbyella punctostriata
Prasopora sp. 51, 83	Stictoporella sp 8
Prasopora hospitalis 48	Streptelasma sp. 62, 6
Previous work4	Streptelasma profundum 66, 69
Protozyga sp 89	Stromatocerium sp6
Rabbit Valley 1, 6, 7, 26, 47, 48,	Stromatocerium pustulosum 57, 69
50, 52, 53, 55, 58, 60, 61, 63, 64, 66, 67, 68, 69, 71, 75, 77,	Stromatocerium rugosum 62, 7
64, 66, 67, 68, 69, 71, 75, 77,	Strophomena sp 65, 81, 8'
80, 82, 84, 88, 89, 91, 93, 94,	Strophomena incurvata 74, 79, 9
96, 97, 98, 101, 102, 103, 105,	Strophomena planumbona 74, 76, 79
106	
	82, 87, 9
Rafinesquina sp. 65, 69, 70, 74, 93	Strophomena tennesseensis 91, 93
Rafinesquina alternata	T. A. G. Railroad Section 30
Rafinesquina deltoidea 91	Telephone Line Section 3
Rafinesquina minnesotensis	Tetradium sp 59, 8
Rafinesquina trentonensis 62, 79	Tetradium cellulosum 57, 7
Raphistoma sp99	Tetradium columnare 73, 8
Raphistoma peracultum 93	Tetradium fibratum 50, 57, 58
Raymond5	99, 62, 6
Resserella sp	Tetradium syringoporoides 81, 8
Resserella rogata '87	Trenton Section4
Rhinidictya sp. 54, 62, 70, 76	Ulrich
Rhinidictya mutabilis 59, 62, 65,	Ulrich and Schuchert
81, 83, 92	Union Section4
Rhombotrypa sp 69	U. S. Highway 11 Section 4
Dhanahatana a	Valermen and
Rhynchotrema sp. 59, 62	Valcourea sp. 9
Rhynchotrema argenturbiem62	Valcouroceras sp5
Rhynchotrema copax51	Voiles Creek Section 3
Rhynchotrema increbescens 19, 55,	Zygospira sp 51, 65, 74, 89, 9
60, 61, 62, 69	Zygospira modesta 17, 52, 62, 65
Rhynchotrema minnesotemsis 19	69, 70, 7
Rocky Face Section 10	Zygospira recurvirostris _ 19, 52, 55
Rostricellula sp 93	65, 69, 70, 74, 79, 82, 83, 9
=	

FOSSILS ZONAL DISTRIBUTION OF STRIKE BELT B STRIKE BELT A STRIKE BELT E STRIKE BELT D STRIKE BELT C MILL CREEK VALLEY LOOKOUT VALLEY CHATTANOOGA VALLEY CHICKAMAUGA VALLEY FOSSILS MINUS ZONES 131211 10 9 8 17 6 5 4 3 2 1 0 1 2 3 4 5 6 7 9 131211 10 9 8 7 6 5 4 3 2 1 0 1 2 3 4 5 6 7 9 131211 10 9 8 7 6 5 4 3 2 1 0 1 2 3 4 5 6 7 9 ALGAE Gryptozoon Solenopora sp. S. compacta SPONGES Cryptophragmus entiquatus Stromatocerium sp S. pustulosum S. rugosum CORALS Columnaria halli Favistella sp. F. halli Fovosites sp. Lambeophyllum profundum Lichengria sp. Strepteloamo ap. S. profundum Tetradium sp. T. cellulosum T. columnare T. fibratum T. syringoporoides WORMS Cornulites flexus BRYOZOA Amplexopora columbiana Arthroclema armatum Atactoporella sp. Batostoma sp. B. Implicatum B. magnapora B. minnesofense B. varum B. winchelli Callopora andrewsi C. dalei C. dumalis C. goodhuemsis C. multifabulata C. pulchella C. ramosa C. ramosa var. rugosa C. sigillaro ides C. subnodosa Constellarid sp. C. floride C. prominens C. varia Dekayella sp. D. praenuntia D. ulrichi Dekayia aspera Eridotrypa sp. E. mutabilis Escharopora sp. E. felciformis E. subrecta Eurydictya multipora Hallopora dalei Heloporo sp. H. spiniformis Hemiphragmus imperfectus Heterotrypa frondosa H. parvulimora Homotrypa sp. H. cincinnationsis H. curvata H. curvata var. praecipita H. cylindrica H. flabellaris H. grandis H. minnesottensis H. obliqua H. subramo:sa Leptotrypa clavis Monotrypa intabulata Monticulopora sp Nematopora sp. Nicholsonella sp. Pachydictya sp. P. follata Petigopora sp. Prasopora sp. P. hospitalis Rhinldictya sp. R. mutabilis Rhombotrypg sp. Stictoporella sp. BRACHIOPODS Ancistrorhynca sp. A. costata Archeorthia ap. Chaetetes sp. Cyclospira sp. Dalmanella sp. Desmorthis nevadensis Dictyonella reticulata Dinorthis sp. D. atavoides Doleroides gibbosus Fascifera subcarinata Glyptorthis sp. G. bellarugosa G. insculpta Hebertella sp H. boreglis H. frankfortensis H. occidentalis H. sinuata Hesperorthis sp. H. tricenario Idiostrophia sp. Leptgeng sp. Lingula sp. Mimelia melonica Multicostella sp. Orthorhynchula sp. O. Hnneyi Oxoplecia holstonensis Pionodema sp. P. minuscula P. subaequata Platystrophia acutilirata P. colblensis P. colbiensis mutata P. crossa P. elegantula P. juvensis P. laticosta P. ponderosa P. precursor P. strigosa P. sublaticosta P. trentomensis Plectorthis fissicosta P. plicatella Protozyga sp. Rafinesquina sp. R. alternata R. ponderosa R. trentonensis Resserella sp. R. corpulenta R. rogata Rhynchotrema sp. R. argenturbiem R. capax R. increbescens Rostricellula sp. R. plena R. rostrata Skenidioi des billingsi Sowerbyella sp. S. punctostriata Strophomiena sp. S. incurvata S. planumibona S. tennesiseensis Valcoured sp. Zygospira sp. Z. modesta Z. recurvirostris GASTROPODS Helicotomia tennesseensis Helopora spiriformis Hormotomia sp. H. bellicin cta H. gracilis Liospira sp. L. progne L. vitruvia Lophospira L. bowdemi L. medialis L. serrulaitus Maclurite's sp. Ophileta llevata Phragmoliites fimbriatus Raphistoma peracutum Sibulites subelongatus PELECYPODS Byssonchia sp. B. intermedia CEPHALOPODS Augustoceras sp. Cyclostomiceras cassinense Cyrtoceras sp. C. vallandinghami Gonioceras sp. G. anceps Michelinoceras sp. M. multicameratum M. sociale Orthoceras sp. Valcouroceros sp. TRILOBITES Bathyurus sp. Calliops callicephala Dipleura dekayi Flexicalymene ap. Isotelus sp. OSTRACODS Bathocypris cylindrica Isochilina sp. I. nelsoni Leperditia sp. L. fabulites